

# **MEETING AGENDA**

# July 19, 2022

Premeeting 4:30/ Regular meeting 5:00 p.m.

- Pledge of Allegiance
- Roll Call:
- 1. Minutes: June 14, 2022

Petitions, Applications, and Public Hearings:

2. Legislative Items

**2.1 GPA2021-02: Western Weber General Plan Proposal**: A public hearing, deliberation, and possible recommendation for the proposed update to the Western Weber General Plan. **Presenter: Charlie Ewert** 

- 3. Public Comment for Items not on the Agenda:
- 4. Remarks from Planning Commissioners:
- 5. Planning Director Report:
- 6. Remarks from Legal Counsel

# Adjourn

The regular meeting will be held in the Weber County Commission Chambers, in the Weber Center, 1st Floor, 2380 Washington Blvd., Ogden, Utah. Public comment may not be heard during administrative items. Please contact the Planning Division Project Manager at 801-399-8374 before the meeting if you have questions or comments regarding an item. A Pre-Meeting will be held at 4:30 p.m. The agenda for the pre-meeting consists of discussion of the same items listed above, on the agenda for the meeting. In compliance with the Americans with Disabilities Act, persons needing auxiliary services for these meetings should call the Weber County Planning Commission at 801-399-8374

# **Meeting Procedures**

# **Outline of Meeting Procedures:**

- The Chair will call the meeting to order, read the opening meeting statement, and then introduce the item.
- The typical order is for consent items, old business, and then any new business.
- Please respect the right of other participants to see, hear, and fully participate in the proceedings. In this regard, anyone who becomes disruptive, or refuses to follow the outlined procedures, is subject to removal from the meeting.

# Role of Staff:

- Staff will review the staff report, address the approval criteria, and give a recommendation on the application.
- The Staff recommendation is based on conformance to the general plan and meeting the ordinance approval criteria.

# Role of the Applicant:

- The applicant will outline the nature of the request and present supporting evidence.
- The applicant will address any questions the Planning Commission may have.

# Role of the Planning Commission:

- To judge applications based upon the ordinance criteria, not emotions.
- The Planning Commission's decision is based upon making findings consistent with the ordinance criteria.

# Public Comment:

- The meeting will then be open for either public hearing or comment. Persons in support of and in opposition to the application or item for discussion will provide input and comments.
- The commission may impose time limits for comment to facilitate the business of the Planning Commission.

# **Planning Commission Action:**

- The Chair will then close the agenda item from any further public comments. Staff is asked if they have further comments or recommendations.
- A Planning Commissioner makes a motion and second, then the Planning Commission deliberates the issue. The Planning Commission may ask questions for further clarification.
- The Chair then calls for a vote and announces the decision.

# **Commenting at Public Meetings and Public Hearings**

# Public comment may NOT be heard during Administrative items, the Planning Division Project Manager may be reached at 801-399-8371 before the meeting if you have questions or comments regarding an item.

# Address the Decision Makers:

- When commenting please step to the podium and state your name and address.
- Please speak into the microphone as the proceedings are being recorded and will be transcribed to written minutes.
- All comments must be directed toward the matter at hand.
- All questions must be directed to the Planning Commission.
- The Planning Commission is grateful and appreciative when comments are pertinent, well organized, and directed specifically to the matter at hand.

# Speak to the Point:

- Do your homework. Obtain the criteria upon which the Planning Commission will base their decision. Know the facts. Don't rely on hearsay and rumor.
- The application is available for review in the Planning Division office.
- Speak to the criteria outlined in the ordinances.
- Don't repeat information that has already been given. If you agree with previous comments, then state that you agree with that comment.
- Support your arguments with relevant facts and figures.
- Data should never be distorted to suit your argument; credibility and accuracy are important assets.
- State your position and your recommendations.

# Handouts:

- Written statements should be accurate and either typed or neatly handwritten with enough copies (10) for the Planning Commission, Staff, and the recorder of the minutes.
- ◆ Handouts and pictures presented as part of the record shall be left with the Planning Commission.

# Remember Your Objective:

- Keep your emotions under control, be polite, and be respectful.
- It does not do your cause any good to anger, alienate, or antagonize the group you are standing in front of.

# June 14-2022 Minutes

Minutes for Western Weber Planning Commission meeting of April 12, 2022, held in the Weber County Commission Chamber, 2380 Washington Blvd. Floor 1 Ogden UT at 4:30 pm.

Members Present: Andrew Favero—Chair Wayne Andreotti Jed McCormick Sarah Wichern Cami Clontz Bren Edwards Casey Neville

## **Pledge of Allegiance**

**Staff Present:** Rick Grover, Planning Director; Steve Burton, Principal Planner; Tammy Aydelotte, Planner; Liam Keogh, Legal Counsel; Marta Borchert, Planner Tech-Secretary

Welcome to the new Planning Commissioner Casey Neville

### 1. Minutes: April 12, 2022; May 10, 2022 Approved

#### 2. Administrative Items

**2.1 LVJ022222:** Consideration and action on a request for final plat approval of Jacquelyn Estates Phase 1 Amended Subdivision. **Presenter Steve Burton.** 

The applicant is requesting final approval of Jacquelyn Estates Phase 1 Amended Subdivision. The purpose of this plat is to allow the lot owners to take over the previously platted open space. The lot owners do not like the existing open space plan that includes a park and trails. The original developer has not installed those improvements, and the land is currently being farmed.

The lot owners in the subdivision approached the county in 2021, requesting to amend the plat so that each owner could own a portion of the open space. If the county allows the proposal, the subdivision will no longer be considered a cluster subdivision. In order for each lot owner to add the previously dedicated common area to their individual lots, the County Commission will need to relinquish the open space easement that was granted as part of the original subdivision approval. All lot owners will need to sign the subdivision plat as well. The following language on the original plat granted the county the open space easement:

We hereby grant and convey to Jacquelyn Estates HOA Inc Owners Association, all those parts or portions of said tract of land designated as Common Areas to be used for recreational and open space purposes for the benefit of each member of Jacquelyn Estates HOA Inc. in common with all others in the subdivision and grant and dedicate to the governing entity a perpetual Open Space Right and Easement on and over the Common Areas to guarantee to the governing entity that the Common Areas remain open and undeveloped except for recreational, parking and open space purposes as may be approved by the governing entity

The Planning Commission makes a positive recommendation for final approval, the open space easement will need to be vacated by ordinance by the County Commission at the same time the subdivision plat is approved by the County Commission.

Where the owners are requesting to become a "standard subdivision" instead of a cluster subdivision, the county

# June 14-2022 Minutes

will need to ensure that the subdivision lots meet the A-1 zoning requirements, as well as the other subdivision requirements. The proposal is a lot averaged-subdivision. The following analysis explains how the proposal meets the applicable ordinances.

Steve Burton states that the lots all now meet the lot averaging size requirements.

Todd Mitchel 4863 (cannot understand from the recording)

Commissioner Edwards askes Mr Burton if owners can build on the easement. Mr Burton states that they cannot build on the open space. There will still be an easement on it. Commissioner Wichern asks why it needs to be cut up and owned individually. Commissioner Edwards is frustrated that the developer did not do what was planned in the first place. He is good with moving it forward. He would like all parties to be in agreement and the conservation easement to stay in place. Commissioner Wichern asks the homeowners why the open space cannot be maintained with the HOA dues.

Brandon 4852 Jacquelyn Parkway As far as can it be maintained, it is just weeds and just needs to be mowed and watered. The land would then be maintained by the land owners for the property just behind them.

There was a lot of discussion from home owners and Commissioners about the HOA and expectations from the HOA and the developer.

Rick Grover stated that phase 2 did not take place because they did not get everything in place with phase 1 before they could move forward with phase 2. The other issue is that once the HOA took over the open space, the responsibility was then theirs.

Commissioner Edwards says that the County has a weed board. You can always contact the county with any weed problem.

Commissioner Edwards motions: I would like to recommend a positive recommendation of this amended Jacquelyn Estates Phase 1 amended Subdivision. This recommendation for approval is subject to all applicable review agency requirements and is based on the following conditions:

1. All, the open space easement stay in place and that if they need to adjust the HOA agreement to follow Sunset Equestrian, so that they could still build a building on it, but that it does stay undevelopable I guess to a point. The second condition is:

2. Prior to going to the County Commission, that they have agreements with all 6 owners in there before it goes before the County Commission

The recommendation for approval is based on the following findings:

- 1. The proposed subdivision amendment conforms to the West Central Weber General Plan.
- 2. With the recommended conditions, the proposed subdivision amendment complies with the Weber County Land Use Code.

Second by Commissioner McCormick. All voted in favor 7-0. Motion passes.

Thank you to the public and the Commission for your participation.

2.2 LVM042221: Request for recommendation of final approval of Mountain Views Land and Livestock Subdivision, consisting of 21 lots. Presenter Tammy Aydelotte

8/10/2021 – Preliminary approval was conditionally granted by the Planning Commission.

# Conditions for Preliminary Approval

- 1. Prior to scheduling for final approval with the Planning Commission, West Warren-Warren Water must issue a will- serve letter. See Exhibit B
- 2. That prior to final approval with the Planning Commission, a secondary egress, that we can see the right of way line and that it is secured and that the applicant as mutually agreed by the applicant and the County, on that line. The development agreement can come prior to recording. Planning is working with the County Attorney's office to make final adjustments to this agreement and submit to the County Commission for final approval.
- 3. A table must be shown on the final plat, showing lot area and widths for all lots within this subdivision, along with the calculated average for each. It must be noted, under the name of the subdivision, that this is a lot-averaged subdivision on the final plat. See Exhibit A
- 4. Updated letter from Health Department for sewer system. See exhibit B

Commissioner Wichern asks that when sewer becomes available, with the homeowners have to switch to sewer. Ms Aydelotte states that there is no requirements at this time.

John Price- owner 646 S -- We are working with the sewer district and we are installing pressurized lines

Chair Favero asks for a motion. Bren Edwards motions the following:

Staff recommends final approval of Mountain Views Subdivision, a lot-averaged subdivision, consisting of 21 lots, located at approximately 1900 S 7500 W, Ogden, UT. This recommendation is subject to all review agency requirements, and the following conditions:

- 1. With the subdivision approval going to the County Commission that they approve the development agreement at the same time which will secure the secondary egress.
- 2. Prior to plat recordation, all required improvements shall either be installed or escrowed for, or a combination of both.
- 3. Prior to receiving final approval from the County Commission, the culinary water provider and secondary water provider approve of the project unconditionally, <u>or</u> sign the subdivision plat.

This recommendation is based on the following findings:

- 1. The proposed subdivision conforms to the Western Weber General Plan
- 2. The proposed subdivision complies with applicable county ordinances

Motion seconded by Commissioner Neville. All in favor 7-0. Motion passes.

- 3. Public Comment for Items not on the Agenda: None
- 4. Remarks from Planning Commissioners: None
- 5. Planning Director Report: None
- 6. Remarks from Legal Counsel: None

# June 14-2022 Minutes

7. Work Session Adjourn to Work Session

Draft Western Weber General Plan Review – Presenter Charlie Ewert


Adjourn

Respectfully Submitted, June Nelson Lead Office Specialist

> The regular meeting will be held in the Weber County Commission Chambers, Break -Out Room, in the Weber Center, 1st Floor, 2380 Washington Blvd., Ogden, Utah.

Public comment may not be heard during administrative items. Please contact the Planning Division Project Manager at 801-399-8371 before the meeting if you have questions or comments regarding an item.

In compliance with the Americans with Disabilities Act, persons needing auxiliary services for these meetings should call the Weber County Planning Commission at 801-399-8374



# WESTERN WEBER PLANNING AREA GENERAL PLAN

Planning Commission Draft (Version 1). This is not yet a complete or adopted document. It is intended for the review of the Western Weber Planning Commission and the general public in preparation for a public hearing to be held on July 19, 2022 at 5:00 P.M. Commentary has been added in red text where additional information or changes may be necessary. The document will be reviewed for grammatical errors at the time it is formatted for final publication. Feel free to report errors, or comments/questions to cewert@webercountyutah.gov

# Acknowledgments

This plan exists due to the tireless efforts and input from many. It is the outcome of the hard work and devotion of the people who reside in and care about the communities within Western Weber Planning Area.

A few who deserve a special thanks:

#### Weber County Board of Commissioners

Commissioner Scott Jenkins (Chair) Commissioner Gage Froerer Commissioner Jim Harvey

#### Western Weber Planning Commission

Andrew Favero – Chair Bren Edwards – Vice Chair Wayne Andreotti Jed McCormic Sarah Wichern Camie Clontz Casey Neville

## Former Western Weber Planning Commissioners Greg Bell

Chad Call

# Weber County Planning Division

Rick Grover – Director Charlie Ewert – Project Manager Steve Burton Scott Perkes Felix Lleverino Tammy Aydelotte Marta Borchert Iris Hennon Alan Coleman

## Weber County Engineering Division

Gary Myers – County Engineer Ashley Thoman Chad Meyerhoffer Tucker Weight Josh Bryant

#### Devoted Community Members – Frequented Meetings

Jill Hipwell Roger Heslop Gene Atkinson Dan and Becky Hammer

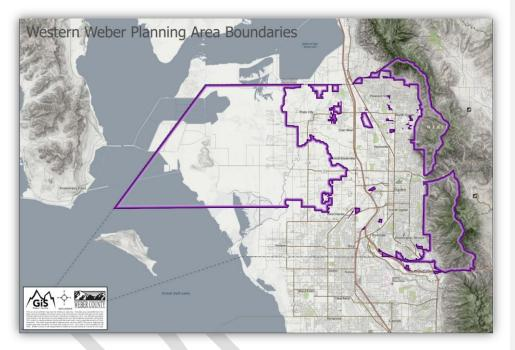
#### Landmark Design, LLC

Mark Vlasic – Principal Lisa Benson – Principal Sam \_\_\_\_\_ John Locke Aubrey \_\_\_\_\_ Township and Range Tim Sullivan

# **Chapter 1: Introduction**

# **Background and Planning History**

The Western Weber Planning Area is all of the unincorporated areas west of the ridge of the Wasatch Mountains, excluding Ogden Canyon. The Western Weber Planning Commission is the planning commission that serves the area.



Utah State Code requires the preparation and adoption of a general plan. Further, it requires the plan to be prepared by the planning commission, then forwarded to the County Commission for review and adoption. A general plan is not intended to be mandatory, and is not a land use law like zoning or development regulations. Instead, the plan is an advisory document intended to help county leadership in their decision making responsibilities. The plan helps guide the creation of ordinances and programs that should be implemented to guide population growth toward a common set of goals; and, because changes over time are often affected by the little day-to-day decisions, the plan also offers a lens through which incremental decisions should be viewed.

The Western Weber Planning Area is primarily populated in two general sub-areas. The Uintah Highlands is an unincorporated area that is south of Ogden City incorporated limits and east of South Ogden City incorporated limits. The unincorporated area west of the urbanized Wasatch Front, identified throughout this document as West Central Weber, has the greatest contiguous unincorporated acreage and is predominantly rural at this time. The remaining unincorporated area west of the Wasatch ridge, usually referred to as unincorporated islands, are peppered throughout the incorporated areas.

#### West Central Weber

[Insert map of area]

#### [Insert population and projections and graph]

The 2003 West Central Weber County General Plan struggled to bridge the gap between protecting property rights and preserving the rural community. On its face, those two things seem counterintuitive. The 2003 plan states:

"On one end of the spectrum land owners are seeking higher density for greater development opportunity. On the other end, many existing residents desire a continuation of 1 unit per acre, 1 unit per 2 acre, and 1 unit per 3 acre densities to maintain animal rights, and to keep separation between housing units."

The 2003 plan could not find a final mutually beneficial solution, so rather than tackling these challenging issues head-on, it deferred a number of planning issues to a later date. It stated that when 580 building permits have been issued in the planning area, there is automatically "triggered" an update of the West Central Weber County General Plan. 580 building permits have not yet been issues, however, at least that number of new residential lots have been entitled.

In 2017 the county adopted a resource management plan. The year prior the state adopted new general plan requirements applicable to counties that included the provision for a county resource management plan. This was done to stimulate the creation of local-level policy considerations for the management of public resources in order to better cooperate and coordinate with the state and federal government during resource planning.

#### Uintah Highlands

#### [Insert map of area]

#### [Insert population and projections and graph]

The plan applicable to the Uintah Highlands prior to the adoption of this plan was titled the *Comprehensive Land Use Master Plan – Southeast Planning Area*, adopted in 1971. This plan encompassed not only the Uintah Highlands, but also parts of South Ogden and Uintah City. This plan contemplated lot sizes that are quite a bit smaller than the 15,000 square foot and 20,000 square foot lots that exist today. However, several rezone proposals over the last few years have demonstrated that there is not a strong desire for smaller lot sizes in the area, and that final remaining undeveloped parcels should follow existing development patterns and not those recommended by the 1971 plan.

#### County unincorporated "Islands"

The unincorporated islands that are peppered throughout incorporated areas have largely not been subject to comprehensive planning. The assumption for these areas is that they will eventually become part of an adjacent city as development occurs.

#### Other Planning

In 2010 the county adopted the *Weber County Housing Assessment and Plan (2012-2014)*. This plan was a collaborative effort between various jurisdictions in Weber County, including West Central Weber. It was intended to provide the moderate income housing plan mandated in State Code.<sup>1</sup>

Also in 2010, the *Weber County Cooperative Pathways Master Plan* was created, in collaboration with other various jurisdictions in Weber County. This plan was never formally adopted by Weber County, and it is unclear why, but it was endorsed by the Weber Area Council of Governments.

<sup>&</sup>lt;sup>1</sup> [Insert state code citation]

#### **Role of Public Engagement**

#### Western Weber Futures Engagement

In 2018, the Weber County Planning Division began holding public outreach meetings to gauge the public's desire for a revamp of the West-Central Weber general plan. This consisted of four public meetings that occurred over the span of about half a year. The Planning Division's intended outcomes of these meetings was twofold: to understand the variety of interests, both common and competing, and to educate the public about the planning process, property rights, and development regulations.

Understanding the community's interests, especially competing interests, is an important step in the planning process. Gauging interests helps planners and facilitators understand the playing field and weigh all appropriate alternatives. Most importantly, it helps flesh out common interests upon which ideas are generated – ideas that just might result in consensus on a community planning. While it may not be possible to get everyone to agree on everything, planning tends to be an iterative process of incrementally building consensus toward a community's desired future. Most of the 2018 findings assembled by staff, all based on public input given at the time, can be found in some form throughout this plan.

Shortly after the 2018 outreach, a petition for incorporation of the entire West Central area was filed with the Lieutenant Governor's Office. At that time, the County tabled the idea of creating a new general plan until it was clear whether any of it would remain unincorporated. The election to incorporate failed in late 2020, after which the County Commission directed the planning division to begin this planning process.

#### Initiating Plan Creation

#### West Central Town Hall

The County hired Landmark Design in 2021 to provide technical assistance in developing the plan and engaging the public. To kick the project off, planning staff held a town hall meeting to meet with the public both in-person and over Zoom video conferencing. The intention of this meeting was to educate the community about growth. It was clear to planning staff that there were many misconceptions about development. One large and reoccurring misconception conveyed to planning staff was the notion that the county has unlimited authority to stop growth from occurring. Through this town hall meeting planning staff help those in attendance understand the county's limitations. In that meeting, planning staff also tried to paint a picture of how 'status quo' growth would look, what it would cost, and emphasized social and community impacts that very low density sprawling growth would create. In this meeting the general plan website was unveiled. After soliciting input, planning staff received 244 comments from the public. Attendees were also encourage to use the website to provide additional feedback throughout the planning process, and to share the website link with their friends and neighbors in the community.

#### Public Open House #1: Scenarios

Building on the concepts derived from the 2018 public process, planning staff and county consultants began designing a future land use map, a future streets maps, and parks and recreation maps. Staff then organized a public open house to once again engage the public in an open discussion about various future community scenarios. Large maps were produced, and participants were encourage to provide their input and desires by drawing directly on the maps. The same type of meeting was later held for the Uintah Highlands.

After the scenarios meeting, planning staff and county consultants revised the maps to address the comments provided in these meetings and from the website. While there were some comments that were critical without being constructive, there were many others that provided planning staff constructive feedback that resulted in actionable outcomes.

#### Public Open House #2: Preferred Alternative

After the maps were revised they were once again presented to the public in a community open house. Community members were again encouraged to write or draw comments directly on the maps. After receiving additional

comments submitted to the website, planning staff and county consultants made requested adjustments to the maps, and published them for final public review.

When published for final public review, plan writing began. Planning staff and county consultants collected all comments received to that date and started forming the chapters herein. As plan chapters neared completion, planning staff presented each and their corresponding maps to the Western Weber Planning Commission.

#### Western Weber Planning Commission Review - Work Sessions

The Western Weber Planning Commission held a series of work sessions that were open to the public and broadcasted over Zoom video conferencing. [\_XX\_] to be exact. The meetings and meeting contents were posted on the project website, on the Utah Public Notice Webpage, and on the County's Planning Division webpage. A few members of the public with a large local social media presence posted notice of the meetings on social media platforms. Despite these efforts, the work sessions were not well attended by the public, except for by a few devoted members of the community, as well as those interest in the area's development prospects.

Building on the public dialogue from the beginning of the public process, the planning commission deliberated over the maps and the text. Planning staff provided the planning commission with facts about the community – including discussions regarding comments and concerns provided by members of the public submitted throughout the entire process. In each meeting the planning commission provided staff with critical feedback and requests for modifications to both the maps and the text.

Western Weber Planning Commission Public Hearing and Recommendation [TBD]

County Commission Public Hearing and Recommendation
[TBD]

This plan is the culmination of that entire process.

Participation Stats 2021-22 [updated through April 2022 *** Will be update through end of plan for final]			
306	Total in-person and online attendees for town hall and public open house		
244	Comments received at town hall and public open house		
248	Email list members		
598	Total project website visits		
154	Online vision confirmation survey participants		
99	Contributions to the online interactive map and idea board		

#### **Plan Structure**

The Western Weber Planning Area General Plan provides a comprehensive vision, recommendations and priorities for the future county. It is divided into nine chapters as follow.

**Chapter 1: Introduction** summarizes the history and evolution of the Western Weber Planning Area and Uintah Highlands and related planning history, give synopsis of the community engagement process, and explains the plan structure and how to use the general plan.

Chapter 2: Community Character discusses community values and vision and provides general guidelines for future developments and improvements.

Chapter 3 Land Use includes an updated future land use map with descriptions of recommended land use categories.

**Chapter 4: Demographics and Housing** provides a demographic snapshot of the county and addresses moderate income housing requirements and includes other strategies to diversify the community's housing options.

**Chapter 5: Transportation** outlines transportation facilities and elements to meet current and future demands and highlights active transportation considerations.

Chapter 6: Utilities & Services describes the community services that support the livability of the community.

Chapter 7: Parks & Recreation examines existing and potential green assets of the county and the networks that can or should connect them.

**Chapter 8: Environment & Resource Management** describes the natural resources of the community and provides recommendations for protections, management and improvements.

**Chapter 9: Weber County "Islands"** addresses the unincorporated areas of the county that lie outside of the contiguous Western Weber Planning Area.

#### Using the Plan

- Goals describe the community's desired vision-based outcomes.
- Principles are statements related to particular goals upon which Weber County will rely in future decision making.
- Action items describe the strategies and actions the County proposes to undertake to achieve Plan
  principles.
  - Action items lists are not exhaustive lists of intended action. Weber County should pursue any available opportunity to take action on implementing a goal or goal principle whether or not the action is listed as an action item herein.
  - Implementation strategies and actions reach across departments and divisions to identify what should be initiated to support the implementation of the General Plan. The costs and funding of implementation should be determined by the County Commission as it considers annual budgets and future budgetary needs.
- Maps are provided for reference throughout the General Plan. In the event a provision of the General Plan text conflicts with information provided in a map, the text provision controls.

# **Chapter 2: Community Character**

#### Vision

Vision: While many residents acknowledge that growth is inevitable, there is a clear desire for it to be carefully and deliberately designed in a manner that preserves, complements, and pays tribute to the agrarian roots of the community. To do this, Weber County will promote and encourage the community's character through public space and street design standards, open space preservation, and diversity of lot sizes and property uses that provide for the living, working, and playing needs of the growing community.

#### **Existing and Projected Conditions**

#### West Central Weber

West Central Weber has significant open lands, most used for farming, pasturing of animals, and other related agricultural pursuits. There is a lot of support from the area's residents to keep the area open and undeveloped. Residents are accustomed to and in general support of the effects of agricultural uses. Agrarian noises, odors, and farm equipment are all part of the agricultural lifestyle that many existing residents love and enjoy. Considering the proximity of the adjacent urbanized area, the relatively dark night sky and lack of light pollution has quite a bit of support from areas residents. There was very little support for filling the existing open lands with large-lot suburban development similar to the development patterns of other areas in southern Weber County or northern Davis County. Several residents stated that they have moved to the area from those locations specifically to enjoy the pastoral life of agricultural uses may encourage existing land owners to continue to farm or ranch the land instead of developing.

The open nature and proximity to the urbanized services and job centers of the Wasatch Front have primed the area for easy development opportunities. Combine this with the fact that under existing zoning regulations a large number of residential development rights already exist but have yet to be built, it is likely that the private market will continue to stimulate the large-lot suburbanization of the area, upending the area's existing pastoral charm and creating the opposite effect of the desires of existing residents.

While less vocal, it also appears that quite a few residents, many of them owning large tracts of land, desire to find areas in which growth can occur in thoughtfully planned patterns, while leaving other areas less developed. Many expressed the desire to help the private market stimulate a variety of housing options and sizes to provide for all stages of life and a variety of family situations.

This dichotomy between the two schools of thought is not new to the area. The 2003 West Central Weber County General Plan stated that at the time "Public hearing comments also indicated a desire to see a continuation of agricultural landscapes, although many who enjoy the views of agriculture do not own or operate farmland, and do not rely on their land for a future retirement." Despite being an issue at that time, the 2003 plan did little to address it. The plan recommended the continuation of the same land-use patterns that are creating the large-lot suburban neighborhoods deemed unfavorable today. Continuing in this pattern will result in a future community character that is far from the agrarian community of today.

Additionally, the Western Weber Futures public outreach process of 2018 resulted in the collection of the following values of owners of both large and small tracts of land:

Values of Large Land Owners	Values of Small Land Owners		
<ul> <li>We need to protect our property rights.</li> <li>We need to protect our ability to subdivide lots for our posterity to live here.</li> <li>We need to protect our ability to subdivide lots to supplement farm income.</li> <li>We need to find a balance between the needs of future populations and our current desire to remain a rural community.</li> </ul>	<ul> <li>We need to protect the farmland.</li> <li>We need to preserve our rural way of life.</li> <li>We need to reduce development potential.</li> <li>We do not want the total buildout potential of the existing one-acre zoning or the suburbar problems that it will bring.</li> <li>We like the existing one-acre lots intermingled with large farm-lots or other open spaces.</li> <li>We do not like density increases over that allowed by the existing one-acre zoning. It bonus density has to be used, it should only be used to enhance or support the rural nature of the community.</li> </ul>		

"Density" is often accused of being the culprit that disrupts a community's character. However, with thoughtful planning and specific design standards, many communities that have found themselves under irreversible development pressure have found a way to minimize the effect that density has on the character of the community.

The key is to embrace that which cannot be changed by accepting that growth will continue with or without thoughtful and forward-thinking planning. It only makes sense, then, to engage in thoughtful and forward-thinking planning.

Staying on the front edge of growth by ensuring it complies with the goals, policies, and implementation strategies of a unified plan will help minimize the negative effects of growth, which in turn will improve the overall quality of life of both existing and future residents. In that vein, the goals, principles, and implementation strategies of this plan are intended to help balance development interests without significant sacrifices to the community's character.

Currently, there are four distinct smaller areas in which historic development occurred. They are Taylor, West Weber, Warren, and Reese. Other smaller areas, such as Kanesville and Blossom, have since been absorbed into adjacent areas or adjacent growing cities. This plan is not intended to provide the finer details of these small areas, but rather future planning should focus on the community character of each through small area planning.

#### Uintah Highlands

The Uintah Highlands area has quite a bit less development potential than West Central Weber. Most of the area was built out with 15,000 and 20,000 square-foot or greater lot sizes, leaving very little easily-developable lands. The community generally enjoys the lot sizes of the area and would rather not see new residences in their neighborhoods built more closely together.

The County should expect future development pressure to focus on open lands that are not as easy to develop. Continued support for exemplary hillside development requirements is imperative.

A greater focus from the public in the Uintah Highlands includes concerns over the safety and efficacy of existing streets, sidewalks, and drainage facilities, as well as needing better access to parks, trails, and recreational opportunities.

#### **Goals, Principles & Implementation Actions**

Community Character Goal 1: A goal of Weber County is to foster a future in which the specific characteristics and differences of each small area within the Western Weber Planning Area are supported and maintained as development occurs.

**Community Character Principle 1.1:** Promote and support the unique community characteristics of each small area.

**Community Character Action Item 1.1.1:** Conduct small area planning that focuses on and addresses the specific community characteristics and unique needs of each small area within the Western Weber Planning Area.

**Community Character Action Item 1.1.2:** Update one small-area's plan annually in a consistent rotation that ensures each plan is routinely reevaluated and readdressed in a traditional planning cycle.

**Community Character Action Item 1.1.3:** Initially, the small-area plans should address and explore the boundaries between the following small areas: Uintah Highlands, Taylor, West Weber, Warren, Reese, and the nonresidential areas west of 8300 West. In time other or diverging small areas may emerge that should be treated differently due to their unique community characteristics.

**Community Character Action Item 1.1.4.** Consider creating a form-based code as part of small area planning.

**Community Character Principle 1.2:** Promulgate the historical and cultural roots of each small area and find opportunities to incorporate the area's heritage into the built environment.

**Community Character Action Item 1.2.1:** Pursue and explore opportunities to display the founding story of each small area plan or unique area within each small area plan.

**Community Character Action Item 1.2.2:** As part of small area planning, inventory historic buildings, farms, and other places. Work with landowners to explore ways to expose and/or preserve the heritage of the place.

**Community Character Action Item 1.2.3:** Support and utilize the Weber County Heritage Foundation and other historic research and preservation groups to document, highlight, and placard historic places.

**Community Character Action Item 1.2.4:** Pursue preservation of, funding for, and design and reconstruction of historic train stations or historic train station museums along the historic Union Pacific Railroad, such as the Reese Station and the West Weber Station.

Community Character Goal 2: A goal of Weber County is to support and encourage the longevity of agricultural opportunities in the Taylor, West Weber, Warren, and Reese small areas.

**Community Character Principle 2.1:** Encourage open space preservation of crop-producing lands in both agricultural and, where appropriate, residential areas.

Community Character Action Item 2.1.1: Amend the cluster subdivision code as provided in Land Use Action Item x.x.x.

**Community Character Action Item 2.1.2:** Support existing and future agritourism operations as a means to supplement farm income.

**Community Character Action Item 2.1.3:** Explore other means by which local agricultural operations may remain financially feasible, such as expanding onsite land-use allowances that will help supplement farm income, provided the uses are not disharmonious to surrounding land uses.

**Community Character Principle 2.2:** Provide support for the importance of local food production and local farm-to-table benefits for Weber County's food economy in support of local farms and reduced environmental impacts.

**Community Character Action Item 2.2.1:** Pursue opportunities to support and create farm-totable operations such as farmer's markets and roadside produce stands in appropriate areas. When determining appropriate areas, evaluate whether there are local food deserts that might be best served by one of these operations.

**Community Character Principle 2.3:** Prepare for the possible need for local agricultural operations as a means of reducing local reliance on non-local food sources in the event of a national or global catastrophe.

Community Character Goal 3: A goal of Weber County is to reduce the unincorporated area's contribution to skyglow and reduce the impact excess and unnecessary lighting has on neighborhoods and communities.

Community Character Principle 3.1: Preserve the darkness of the night sky.

**Community Character Action Item 3.1.1:** Create lighting standards that require all new outdoor lighting to be directed downward and away from the night sky.

Community Character Principle 3.2: Protect the community from nuisance light glare.

**Community Character Action Item 3.2.1:** Create good-neighbor lighting standards that require all new lighting devices to be shielded in a manner that casts no light onto adjacent properties where the light is unwanted.

Community Character Action Item 3.2.2: Where public or community lighting, such as street lighting, is deemed necessary or desired, ensure the lighting devices follow the Community Character Action Items of 3.1.1 and 3.2.1.

Community Character Goal 4: A goal of Weber County is to preserve the character of current neighborhoods by encouraging new residences to have similar separation distances along street rights-of-way.

**Community Character Principle 4.1:** Support maintaining the appearance of existing developed areas with lot design standards.

**Community Character Action Item 4.1.1:** In areas where minimum lot area changes, consider minimum side setback standards that are the same or substantially similar to those in effect in the prior zone.

**Community Character Action Item 4.1.2:** In areas where minimum lot area changes, consider minimum lot width and frontage standards that are the same or substantially similar to those in effect in the prior zone.

#### Community Character Goal 5: Ensure development activities are safe from geologic hazards.

**Community Character Principle 5.1:** In the Uintah Highlands area, ensure new development does not pose a geologic risk to itself, or past or potential future development.

**Community Character Principle 5.1:** Continue to pursue geologic hazards assessments for new developments in areas that are within a geologic hazards study area.

# **Chapter 3: Land Use**

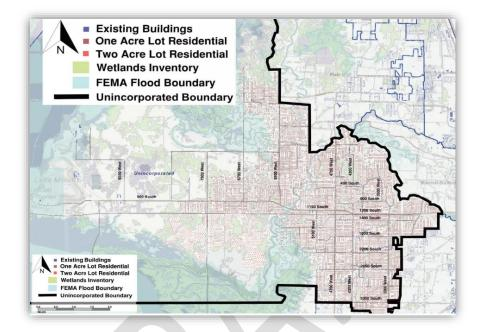
# Vision

Vision: Guide and encourage land uses to be organized in a manner that supports the creation of community and enhances the community's character. Provide a wide range of land use options, each in their own appropriate areas and contexts, so that existing and future occupants of the area can enjoy a self-sustaining social and economic environment. The focus should not only be on the utility of land uses and infrastructure, but also on their aesthetics. Carefully shaping beautiful neighborhoods using proven methods of lasting value will provide for a future community that can prevail over the rise and fall of temporary rolling economic, social, and design trends.

#### **Existing and Projected Conditions**

In West Central Weber, a recurring statement from the public was that a one-acre lot is "too small to farm and too large to mow." This sentiment reflects the challenges of the emerging large-lot suburban development patterns of the existing one-acre minimum zoning of the area. It is obvious that a large portion of the public would like to see the area remain "rural" and "country," however the existing zoning and market-driven forces continue to lead to the replacement of rural undeveloped lands with the maximization of density by the creation of one-acre residential lots. For a community that is accustomed to seeing a few one-acre lots surrounded by large acreages of undeveloped land, it is understandable that many in the community have it pre-envisioned that this land use pattern is what the existing one-acre zoning is intended to accomplish.

Through the public involvement and education process of this plan, county staff has demonstrated to the public the full-buildout potential of the existing one-acre and two-acre zoning of the A-1, A-2, and A-3 zones (Figure X). Subtracting area for floodplain, wetlands, and streets, the basic buildout of these zones in the unincorporated area of Western Weber is approximately 16,000 new dwelling units.



This demonstration seemed to be instrumental in resetting the expectation of what the one-acre zone will actually provide for the community, and, for the most part, the future of large-lot suburban sprawl that it yields is undesirable.

It became clear to quite a few residents that a buildout of 16,000 dwelling units combined with existing growth trends, it is highly likely that the Wasatch Front's growing population will push people into the relatively undeveloped areas of the unincorporated area. It also became clear that unless action is taken now to shape the growth into a cohesive place that provides lasting value, the area will fall the way that many neighboring large-lot sprawling communities have fallen: into the monotony of a cookie-cutter suburbia.

Through this public involvement and education process, several stalwart advocates of a no-growth future have since become new advocates for the smart-growth planning principles found in this plan.

TABLE X: UNINCORPORATED WESTERN WEBER COUNTY ACREAGE BY ZONE AND ACTUAL USE.	Acreage Zoned for Use (2022)	Actual Acreage Used (2022)
Agriculture	28,493	19,497
Residential	0	4,693
Commercial	45	6
Manufacturing	8,885	1,412
Shoreline/Lakebed	29,896	29,896
Undeveloped and non-greenbelt	N/A	11,815
Total Acreage:	67,319	

Source: Weber County GeoGizmo and Weber County Assessor's Office. Table excludes Uintah Highlands and unincorporated islands.

TABLE X: UNINCORPORATED WESTERN WEBER	Actual	Actual	20-Year
COUNTY LAND USE ACREAGE CHANGES, 2002-	Acreage Used	Acreage Used	Percent
2022.	(2002)	(2022)	Change
Agriculture	28,493	19,497	-31%
Residential	2,839	4,693	65%
Commercial	3	6	100%
Manufacturing	1337	1,412	6%
Shoreline/Lakebed	29,896	29,896	0%
Source: 2003 West Central Weber County General Plan and	Weber County Asses	ssor's Office. Table	

excludes Uintah Highlands and unincorporated islands

#### Agricultural Land Uses

Agricultural land use has been rapidly declining over the past two decades. According to the 2003 West Central Weber County General Plan, in 2002 there were approximately 28,116 acres of agricultural uses in the contagious unincorporated area west of the Wasatch Front. According to data retrieved from the Weber County Assessor's Office, current agricultural land uses equal approximately 19,497 acres. This amounts to a total loss of 8,619 agricultural acres in two decades, which is approximately 30.5 percent of the total agricultural acreage that existed in 2002. Part of the loss of agricultural acreage can be attributed to the annexation of land into adjacent cities, and another part can be attributed to the conversion of agricultural land to residential lots.

A challenge for the viability of agriculture in the area is that as many of the legacy farming families propagate, the legacy farm is divided amongst heirs. Each division makes each resulting parcel smaller, leading to less contiguous agricultural acreage. Without sufficient contiguous agricultural acreage, the local farm industry does not have the same economy of scale needed to compete with big agriculture. In turn, to make ends meet many larger landowners supplement their farm income by dividing and selling parts of their lands.

As the legacy farms are divided and dispersed, even those in the area who are still able to profit from farming are faced with the challenge of making their agricultural operations coexist in harmony with newly emerging residential subdivisions. An agricultural economy of scale needed to compete with big-agriculture requires scaled-up operations and equipment that can inadvertently slip an agricultural use into a community impact more akin to industrial operations. While the agricultural heritage of the community should be preserved, current trends will result in the waning of agricultural operations in Weber County.

There are methods to support the longevity of agricultural uses in the area. First and foremost, areas that are suitable for long-term agricultural operations and sufficiently buffered from residential encroachment should be identified. Second, a program that enables the residential land rights to be moved or retired from the agricultural land in exchange for reasonable landowner compensation should be established. This will enable a landowner to supplement farm income without giving up land. To compensate the land owner for the reduction of the development rights, there are several revenue-generating options available. A locally run nonprofit land trust could be formed to raise funds for the purchase of development rights; the county could require developers to purchase a percentage of their development rights from a willing seller; or, if supported by residents, the county or another local governing entity (like a municipality or the parks district) could impose an open space tax to compensate for the retirement of development rights.

Another method of support is the clustering of lots in exchange for the preservation and conservation of meaningful agricultural open spaces. This is what the County's current cluster subdivision ordinance is intended to do; however, the ordinance is resulting in parcels that are still too small to reasonably farm, and, by the very nature of the development, exacerbating the problem by packing housing near what may otherwise be viable agricultural operations. It seems for the cluster subdivision ordinance to support agricultural uses, a greater amount of land

should be required to be preserved for agriculture – perhaps even in an area that is removed from the residential component of the development.

#### **Residential Land Uses**

The 2003 West Central Weber County General Plan estimated 1,318 dwelling units in 2002. County Assessor data shows that increased by 30 percent in the past two decades to 1,719. Additionally, there are more than 200 vacant residential lots on record, most of which have been recorded within the past five years. Some of the vacant lots are ready to be built on, others are still in some stage of subdivision development and will be available for building soon. Regardless, development pressures continue to mount because the supply of developable lots is insufficient to meet the housing needs of the growing population.

TABLE X: UNINCORPORATED WESTERN WEBER RESIDENTIAL UNIT CHANGE, 2002-2022.	2002 Count	2022 Count	20-Year Change	Percent
Dwelling Units	1,318	1,719	30%	

Source: 2003 West Central Weber County General Plan and Weber County Assessor's Office. Table excludes Uintah Highlands and unincorporated islands

#### [Insert here: Figure X depicting housing types that this plan anticipates]

Large-sized residential lots. The majority of the 4,693 acres held in residential land uses are large-sized residential lots of half-acre or greater. In West Central Weber, most of these are at least one acre in area, while in the Uintah Highlands most of the large-sized lots are half-acre or greater. These lots have their place in the Western Weber Planning Area, however, the expense they generate to the County in terms of service expenditures compared to tax revenue is significantly disproportionate considering other land-use types. Currently, to provide the level of services that the County provides in the Western Weber Planning Area, the cost of those services has to be supplemented by taxpayers living elsewhere. For the community to be financially sustainable and independent, considering the growing support for incorporation amongst land owners in the area, this land use type must be offset with revenue-generating land uses. While smaller single-family residential lots still yield a net negative tax-base generally, the concentration of dwelling units in proximity to transportation corridors creates a market-base for the provision of commercial services. In turn, the retail and property taxes from these commercial services provide the necessary funding to cover the cost of services. The County should be cautious and thoughtful about where large-sized residential lots are located in relation to other land uses and market forces. The future land use map shows that this lot size is to be preserved as-is in the Uintah Highlands. In West Central Weber, the land use map shows that this

Medium-sized residential lots. When reviewing the future land use map, the biggest proposed land acreage change is in West Central Weber. Most of the area is proposed to become medium-sized residential. In the Uintah Highlands, the area on the map with this designation is already mostly developed as 15,000 square-foot lots. The same or a similar development pattern should be expected for all areas with the medium-sized residential lots designation.

Rezoning property to a zone reflective of this designation is not intended to be a by-right or free zone change. When granting a rezone to a zone that provides greater land-use rights, the outcome, whether intentional or not, is a greater or more marketable land value. One criticism of development is that it creates profits for the landowner or developer while adding costs to the community. To address this concern, a land owner or developer looking to rezone into this zone should be required to provide a public benefit that is commensurate with the benefits the landowner or developer will enjoy by developing.

Mixed-use residential and the "missing middle." The areas on the future land use map designated as "mixed-use residential," are intended to create opportunities for a wide variety of housing options. The desire is to allow and encourage the market to provide for the current housing scarcity that is currently driving up housing and real estate

costs. At this time in 2022, there are more families than available housing across the Wasatch Front region. This scarcity, in turn, has created an affordable housing crisis in the planning area. Providing sufficient supply to balance the supply and demand forces will contribute to providing a better balance of housing affordability in the area.

One type of housing that is especially missing -- known as the "missing middle" -- is the type between higher density apartments/condos and single-family residences. Townhomes, connected patio homes, du-/tri-/quad-plexs, and similar housing styles may provide a more palatable option for families who cannot afford a single-family residence, but do not want the lifestyle of a higher density apartment complex. Encouraging regulations that support the creation of this housing option, and ensuring the viability of long-term maintenance, will be an important component of creating a community that can provide for all stages of life and family situations.

Master-planned development. Utilizing the county's current master plan development overlay zone, working with landowners to master plan large swaths of land provides community benefits that due to the economy of scale cannot usually be realized for smaller subdivisions. The county should encouragement master-planned communities that create a distinct sense of place and provide for all stages of life and family situations. This will be an important factor for a developer to consider when negotiating real estate contracts. A better development yield is more likely to result in more acreage included in a development, which is then more likely to lead to a master-planned community. Being open to new opportunities to find mutual-gain solutions will provide benefits to both the future landowners in the community and as well as existing residents if negotiated correctly.

**Clustered Development.** The current version of the cluster subdivision code was adopted in 2017. Only two subdivisions have been approved in Western Weber under this development pattern, both meeting stiff resistance from neighbors and decision-makers due to the resulting small lot sizes. However, both subdivisions have been successful at providing significant agricultural open space contributions -- which is what the leading legislative goal was when this version of the cluster code was adopted. Both subdivisions have farmers who will farm the land.

It appears now that public perception has shifted. Rather than focusing on retaining farmland, the desire fleshed out during the public process of this plan is to preserve large useable recreation spaces alongside new residential lots, and not focus on the preservation of agricultural uses in residential areas.

Density averaging. Density averaging is a development tool that is relatively new to the unincorporated areas of Weber County. Reducing minimum lot sizes for some lots within a development in exchange for others being larger – leading to a total number of lots that is equal to what otherwise would be allowed using standard lot size requirements, has proven to be a valuable tool that can yield a variety of lot-size options. The variety provides the developer with the benefit of a more diversified product portfolio, while offering the public the benefit of integrating more affordable lots into the same neighborhoods as more costly lots. Variety, integration, and diversification is a cornerstone of creating a balanced community of lasting value that is less likely to result in the congregation of lower-valued residences that turn into blighted and problematic neighborhoods.

**Residential development in Uintah Highlands.** One notion fleshed out of the public involvement process in the Uintah Highlands is that if new single-family residential housing is separated similar to existing development, then even if the lot areas are reduced in some locations the appearance of the neighborhoods will generally remain the same when viewed from the public street. The effect of doing this will result in the creation of shallower lots of the same or substantially similar width. The market is already showing support for lots that are wider than they are deep. Homebuilders are finding that homes that occupy more street frontage tend to be more popular. This is likely because they appear larger from the street than a narrower home in the same area.

#### Mixed-use commercial

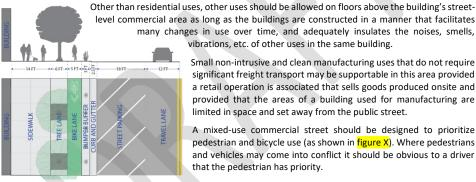
The areas of the future land use map designated as mixed-use commercial are intended to provide a village center in which a variety of land uses can occur nearby. There are currently (2022) no mixed-use commercial uses in the planning area. The closest adjacent mixed-use commercial area comparable to that anticipated herein can be found in the Junction development or 25<sup>th</sup> street in Downtown Ogden City. However, it is unlikely that the mixed-use areas displayed on the future land use map will be on the same scale as Ogden's Downtown area. In each mixed-use area

there should be at least one community "main street." The main street should provide retail sales, services, eateries, and related activities that make the street interesting to use. These uses should be located behind building facades that are at the level of the street and directly adjacent to the street's sidewalk, with plenty of window and door openings facing the street to capture the attention and interests of pedestrians as they engage their public spaces, browse, shop, eat, and play.

#### [Insert here: Graphic X comparing the scale of Ogden's downtown urban area to the smaller planned villages]

On floors above a building's street-level commercial area, a wide variety of uses should be allowed. Most of this floor area is likely to, and should, become multifamily residential space. Congregating a dense population base in a mixeduse and walkable village center will help do the following:

- Concentrate the provision of governmental services for a greater number of people into a smaller footprint, thereby reducing the community's overall tax burden.
- Create a stronger property tax base that better supports the infrastructure costs of rural and suburban areas that are not in a village center.
- Create the demand for the street's commercial services, thereby building a commercial tax base.
- Help facilitate the viability of public transportation to the area, creating a transit-oriented development that will raise the local street's infrastructure improvement priority for funding awards from the State or Wasatch Front Regional Council.



Vehicle oriented commercial

many changes in use over time, and adequately insulates the noises, smells, vibrations, etc. of other uses in the same building. Small non-intrusive and clean manufacturing uses that do not require

significant freight transport may be supportable in this area provided a retail operation is associated that sells goods produced onsite and provided that the areas of a building used for manufacturing are limited in space and set away from the public street.

A mixed-use commercial street should be designed to prioritize pedestrian and bicycle use (as shown in figure X). Where pedestrians and vehicles may come into conflict it should be obvious to a driver that the pedestrian has priority.

In contrast to mixed-use commercial areas where the streets are designed to signal pedestrian priority, the streets in vehicle oriented commercial areas are designed to shift usage priority toward vehicles. This is not to say that vehicles should have priority at all times; the streets should still focus design on safety and ease of use for the most vulnerable people in the population, including but not limited to those who do not drive, those who cannot drive, and those who have special needs protected under the Americans with Disabilities Act.

Vehicle-oriented land uses are those that are intended to provide for vehicle-related land uses. These include bigbox shopping areas, gas stations, vehicle repair shops, and businesses with drive-through restaurants. Similar comparable vehicle-oriented uses can be found along 12<sup>th</sup> street in Ogden City. Vehicle-oriented uses belong at and around the intersections of arterial or collector streets.

Like the mixed-use commercial areas, vehicle oriented commercial land uses can coincide with residential land uses, provided that the street-level of each building is reserved for uses that best support those traveling by vehicle.

#### Heavy commercial

Areas on the future land use map designated as heavy commercial are intended to accommodate the heaviest commercial uses as the land transitions westward into industrial and manufacturing uses. Heavy commercial uses are more intrusive than typical vehicle oriented or pedestrian oriented retail uses. They include sales and services of and for heavy machinery, contractor and construction equipment, semi-industrial uses of a smaller scale or impact than typical industrial uses, and uses with retail or wholesale sales that are frequented by specialty customers rather than the typical public retail customer, or that conduct sales primarily through shipping or freight services.

Design, architecture, and landscaping requirements in the heavy commercial areas are generally less intense than they are in vehicle-oriented or mixed-use commercial uses due to the decreased use of the area by the general public, but because these areas can quickly become blighted or unattractive without adequate investment in site design, building architecture, and landscaping requirements are still important considerations within the scale and context of the uses.

#### Business or Tech Park land uses

Business, tech, and innovation parks are generally a low-intrusive use on their neighbors as long as traffic impacts and site design, architecture, and landscaping are addressed to provide a pleasant and harmonious built environment. Tech parks can provide significant contributions toward onsite public recreation and green-space investments that can tie adjoining land uses or neighborhoods together through the park's campus.

#### Industrial land uses

The far western part of the Western Weber Planning Area, west of 8300 West, has long been planned as a large industrial site. At this time, the Weber County Commissioners are pursuing certification of the area as an industrial mega site by the Economic Development Corporation of Utah. The area currently zoned for manufacturing uses exceeds 8,000 acres, and approximately 5,000 acres of that are owned by a single landowner.

Weber County desires this area to build-out as an industrial, manufacturing, innovation, and tech mega site that provides jobs for current and future residents of Weber County, especially the growing population of the Western Weber Planning Area. Attract diverse employers that offer a wide range of jobs and salaries, the area should be designed in a manner that is attractive and well kempt; similar to Ogden City's newer BDO facilities.

The area should have a layout that is truck-traffic friendly, but that also provides opportunities for employees to walk to local food establishments or enjoy the outdoors during breaks.

The intensity of allowed manufacturing or industrial operations should decrease generally from west to east, and fade into heavy commercial buffering 8300 West. This transition will offer a buffer between residential uses and incompatible heavy manufacturing uses.

#### Mining and gravel extraction

Mining, gravel extraction, and other mineral resources are addressed in Chapter 8: Environment & Resource Management.

#### **Open space land uses**

Open space land uses include natural open space, parks and recreation, and agriculture. More about Parks and Recreation can be found in Chapter 7, and more about agriculture can be found earlier in this chapter.

There are large swaths of land in the northwestern and southwestern parts of the planning area that are currently owned by the State of Utah and generally maintained as natural open space. The area to the northwest encompasses much of the Little Weber River inlet to the Great Salt Lake. The area to the southwest encompasses much of the land around Ogden Bay, which is generally the inlet to the Great Salt Lake from the Weber River. Both areas have valuable bird nesting habitat. The State governs the areas with a resource management plan. More about Resource Management in the planning area can be found in Chapter 8.

There are private lands surrounding the state-owned lands that may also provide valuable contributions to migratory wetland birds. In addition, due to a fairly high-water table throughout the area, there are other private lands that have or once had wetlands. The Army Corps of Engineers have mapped significant wetlands near the Weber and Little Weber Rivers, as well as in other areas in West Central Weber. In order to develop wetlands, the land owner is often required by the Army Corps to compensate for the loss by creating more wetlands in areas valuable for wetland conservation. Creating a wetland bank, or land that can be used to create wetlands to compensate for other wetland losses, near lands maintained by the state for bird nesting habitat will help facilitate an orderly development of land while also boosting the protection of waterfowl. The County should find opportunities to work with landowners near bird nesting areas to provide for wetland banking.

#### Smart growth planning

As the community grows it has an opportunity to champion smart growth principles without being draconian or overly burdensome. Smart growth principles usually require more thoughtful development patterns that more effectively consider the needs of the greater good. They are often more expensive to implement and as such are not typically volunteered by a developer or otherwise stimulated by private market forces. Often, the government's application of smart growth principles can appear to be a governmental overreach in its impact on the free market. It has been described as a governmental "taking" of what would otherwise be a landowner's or developer's profits.

However, the position the planning area is in at this time essentially upends that appearance. By enabling new densities above those already entitled to the land, the county is essentially "giving" the value of new development; a value that would not otherwise be available to the landowner. As long as the smart growth principles that are applied to new development do not substantially negate this new value then the net outcome still results in a governmental "giving" of some margin to each land owner.

The following smart growth principles are relevant to every community in Weber County, but likely most relevant to West Central Weber.

#### Street connectivity.

Today there are relatively few streets in the unincorporated areas. As can be observed in the Uintah Highlands, optimally planned street connectivity can easily fall by the wayside when an area develops one parcel at a time.

The best connections for streets are four-way intersections. They offer the most efficient connections for adjoining neighborhoods and tend to provide a more logical and directional street layout that is easier to use. Cul-de-sacs are unsurprisingly the least efficient and should be avoided in smart growth development. In 201X, the Wasatch Front Regional Council funded the creation of a street connectivity policy based on the potential development of West Central Weber. That policy can be observed in Appendix X.

#### Pathway and trail connectivity.

If street connectivity is an important smart growth principle, then pathway, trail, and sidewalk connectivity should be an even more important principle. If a community is designed to focus transportation resources only on vehicles, then the residents of that community are only given one safe choice.

Strong pathway and trail connectivity considers that human nature leads to the use of paths of least resistance. Pathway connectivity should occur more frequently than street connectivity. More regarding pathway design and connectivity can be found in Chapter 5: Transportation.

#### Open space and recreation facilities.

Providing for the emotional, mental, and physical wellbeing of residents is another smart growth principle. Communities with plenty of open space and recreational opportunities tend to have lower crime rates, better overall physical health, better social connections, and a better and more meaningful quality of life. More regarding open space and recreation can be found in Chapter 7: Parks & Recreation.

#### Dark sky consideration.

Although finding relief from skyglow resulting from the adjacent urbanized Wasatch Front may be a challenge, many residents of West Central Weber expressed their desire to preserve the appearance of the night sky as it is now. If new development in the area follows the same dark sky regulations already applicable in the Ogden Valley, then future residents might be able to enjoy star gazing like current residents can. At the very least, adopting dark sky regulations will help keep new development from creating additional skyglow. The Wasatch Front's ever increasing skyglow is already threatening the North Fork Park's Bronze status as designated by the International Dark Sky Association.

#### Culinary and secondary water conservation planning.

Utah is the second most arid state in the United States. At the time of this writing, 99.4 percent of the state is in a severe drought<sup>2</sup>, which is a D2 category drought on a five-category scale (D0 – D4). Almost 70 percent of the state hit the worst drought category, a D4 – Exceptional Drought, during the 2020-2021 winter season. Water conservation should be one of the highest priorities when considering new growth in the planning area. At the forefront of the planning area's water concerns is how little coordination is occurring between culinary water providers and secondary water providers. Weber County does not provide water services in the planning area and has very little regulatory authority, if any, over the various culinary and secondary water service providers. The best future outcome for the growing area is for all of the water resources to be managed by as few entities as possible. This will provide the most consistent approach to water planning and services for the area. In addition, to preserve water during drought conditions to be used where it is critically needed, secondary water uses should be minimal. Learning from the outdoor water uses of the greater Phoenix area may serve the planning area well.

#### Emissions and air quality.

While planning for growth county leaders should be cognizant of the impact that new buildings and cars have on air quality. Not only will better street efficiencies help reduce air pollution as previously mentioned (approximately 42 percent of air pollution results from automobile uses), increasing the efficiency of buildings will further help reduce pollution sources. Approximately 30 percent of the area's poor air quality is created by residential and residential supporting uses.<sup>3</sup>

#### Renewable energy.

Supporting the local electrical grid with renewable resources will help the area become more energy independent. While it is unlikely the area will ever be fully energy independent, energy resources to provide for an increasing population is and will continue to become more important. As one of the most arid states in the nation, the solar index of the planning area is also optimal for photovoltaic power generation. Solar generation should be a consideration when the county considers development proposals that seek above the zone's minimum allowance.

<sup>&</sup>lt;sup>2</sup> Drought.gov. April 19, 2012. *Current U.S. Drought Monitor Conditions for Utah*. Pulled on April 21, 2022 from https://www.drought.gov/states/utah#:~:text=Drought%20in%20Utah%20from%202000%E2%80%93Present&text =Since%202000%2C%20the%20longest%20duration,affected%2069.99%25%20of%20Utah%20land.

<sup>&</sup>lt;sup>3</sup> Utah Department of Environmental Quality. June 10, 2019. *Taking Stock of Emissions in Utah*. Pulled on April 21, 2022 from https://deq.utah.gov/air-quality/taking-stock-of-emissions-in-utah

#### **Goals, Principles & Implementation Actions**

Land Use Goal 1, Residential: As residential growth occurs, a goal of Weber County is to ensure it is deliberately and thoughtfully planned in patterns that support efficient organization of infrastructure and services, provide for a variety of housing options and familial situations and, in tandem with **Transportation Goal X** is implemented in a manner in which infrastructure keeps pace with growth rather than stimulating leap-frog development patterns.

Land Use Principle 1.1, Residential: Areas planned for large residential lots should be the areas that are on the general periphery of sewer services but too far removed at the time of their development to justify extending sewer to the lot(s).

Land Use Action Item 1.1.1, Residential: In areas planned for large lots, a lot that is less than 20,000 square feet should not be allowed.

Land Use Principle 1.2, Residential: Areas planned for medium-sized residential lots should be the areas that have access to sewer services or, with the installation of sewer infrastructure at the sole expense of the developer, can be given access to sewer services.

Land Use Action Item 1.2.1, Residential: In areas planned for medium-sized lots, the County should consider rezoning property to allow 15,000 square-foot lots. Generally, this coincides with the RE-15 zone. A rezone of this nature should only be allowed if smart-growth implementation strategies are volunteered by the developer, as provided in Land Use Principle XXX.

Land Use Action Item 1.2.2, Residential: Smaller lot sizes, generally as small as ¼ acre on average, in areas planned for medium-sized lots could be allowed for master-planned communities, lot averaged subdivisions, connectivity incentivized subdivisions, cluster or conservation subdivisions, and other developments that propose to implement exemplary smart-growth principles, as provided in Land Use Action Item X.X.X. There may be benefit to encouraging and incentivizing large acreage master planned development with additional density based on commensurate public benefit both inside and outside of the proposed master planned. Additional density should be considered to provide this incentive.

Land Use Action Item 1.2.3, Residential: In the Uintah Highlands, if located along a major neighborhood or minor collector street, lot width requirements should be at least 100 feet to cut down on street access.

Land Use Principle 1.3, Residential: In areas planned for mixed-use residential, as illustrated on the Future Land Use Map, a variety of housing types and lot designs should be allowed.

Land Use Action Item 1.3.1, Residential: Create a mixed-use residential zone, or similar development regulatory tool such as a form-based code, that allows a wide variety of housing options. A variety of housing options can be created by substantially reducing lot development standards, allowing more than one residential unit per lot, allowing zero or very low side-yard setbacks, and increasing building height allowances. Establish building height allowances that are sensitive to the surrounding existing and planned land use and development.

Land Use Action Item 1.3.2, Residential: With the creation of the mixed-use residential zone or similar, create building design standards that will support context-appropriate scale and help avoid unsightly appearing mobile-home or tiny-home developments. Ensure shear-wall massing, and vertical and horizontal planes or lines are broken at certain intervals to avoid buildings that appear uninteresting. Continue to support a minimum width requirement for a single-family dwelling.

Land Use Action Item 1.3.3, Residential: Create a development tool such as or similar to a planned unit development that will enable administrative approval of a wide variety of housing types, styles, and options.

Land Use Action Item 1.3.3, Residential: In tandem with Land Use and Action Item 4.1.3, establish a program in which residential density can be increased if the developer purchases an agricultural conservation easement in areas shown on the future land use map as planned for agriculture. Establish the densities that will be authorized when creating the program and related ordinance.

Land Use Principle 1.4, Residential: Smart-growth principles should be implemented before or in tandem with residential rezones being approved. Regardless of the land use designation on the Future Land Use Map, the County should not entitle new density without the overarching guidance of smart-growth principles.

Land Use Action Item 1.4.1, Residential: Amend the subdivision ordinance to create a basic smartgrowth implementation policy prior to making significant changes to the zoning map.

Land Use Action Item 1.4.2, Residential: A rezone request that will yield twice as many residential housing units than the current zone allows, including mixed-use and vehicle-oriented commercial, should only be considered with a concept plan that demonstrates smart-growth principles.

Land Use Action Item 1.4.3, Residential: A rezone that is adopted contingent on the successful execution of a concept plan should revert the zone to the prior zone if the development does not come to fruition within a specified period of time.

Land Use Action Item 1.4.4, Residential: Implement street infrastructure that is designed to a human scale instead of designed to necessitate automobile use. See Transportation Action Item y.x.x for more details.

Land Use Action Item 1.4.5, Residential: Outdoor watering needs should be minimized. Require pressurized secondary systems separate from culinary and firefighting systems. Require low-flow and drip irrigation systems, and allow no more than 5,000 square feet of a residential lot to be turfgrass. See Utilities and Services action Item y.x.x

Land Use Action Item 1.4.6, Residential: Additional density allowances in addition to those contemplated by Land Use Action Item 1.3.1 [the 15,000 sqft provision] should be considered for the implementation of exemplary smart growth development principles. Exemplary smart growth should include all of the following, among others deemed important by the County at the time of the rezoning:

- provisions for a wide variety of housing options;
- use of lot-averaging to create smaller lots/housing that responds to needed moderateincome housing;
- strong trail network with excellent trail connectivity that prioritized bicycling and pedestrians over vehicles;
- strong street connectivity and neighborhood connections that avoid the use of cul-desacs or dead ends;
- large and meaningful open space areas with improved parks, recreation, etc.;
- Homes that have higher efficiency ratings than required by local building codes;
- Homes that have solar-paneled rooftops and watt-smart<sup>4</sup> compliant batteries;
- Provisions that create attractive communities for the long term and that create a distinctive sense of place.

<sup>&</sup>lt;sup>4</sup> See Rocky Mountain Power's Wattsmart battery program. https://www.rockymountainpower.net/savingsenergy-choices/utah-wattsmart-battery-program.html

Land Use Action Item **1.4.7**, Residential: Repeal the use of the cluster subdivision code from the Western Weber Planning Area. Adopt a new "park-amenitized" subdivision tool that requires meaningful park space and park improvements. Such an ordinance may consider the following:

- Require no less than 50 percent open space donation.
- On the remaining 50 percent, reduce the lot size requirement to an average of 50% of the zone's minimum.
- Allow no more than 50 percent of the lots to be reduced to a size that equals 25 percent of the zone's minimum.
- Only allow residential lot or unit bonuses for a cluster subdivision that preserves at least 20 acres of recreational open space, or another open space area that provides a community benefit.
- Require the open space be developed as a public park and offered to the park district or other jurisdictional agency for operations and maintenance. If no park is desirable or acceptable at the time, then allow the open space to be either owned and operated by the subdivision's homeowner's association, or held privately as preservation or conservation land. Encourage third-party conservation easement ownership.
- Instead of preserving open space in the same subdivision, allow a proportionate acreage to be donated and improved as public park space elsewhere within half-mile of the subdivision, as may be desired by the park district.

Land Use Action Item 1.4.8, Residential: To encourage a variety of housing options, lot-averaging requirements should be amended to allow lots that are no less than 50 percent of the minimum lot area and width allowed in the development, provided the total number of lots equals the same average density otherwise allowed.

Land Use Action Item 1.4.9, Residential Reduce the county's flag lot standards to be no less than twice the area otherwise required for a lot in the development. The area of a flag lot should not be counted toward lot averaging.

Land Use Principle 1.5, Residential: Buffer uses that are dissimilar or will be disharmonious adjacent to each other.

Land Use Action Item 1.5.1, Residential: As provided on the Future Land Use Map, provide land use buffers between dissimilar uses. Commercial areas should be buffered from single-family residential areas with mixed-use residential. Heavier commercial or manufacturing uses should be buffered from residential uses with uses that gradually increase in intensity.

Land Use Goal 2, Commercial: As growth occurs, ensure that sufficient commercial opportunities are available to keep pace with market demands. Provide locations in select Western Weber unincorporated areas for commercial ventures that will help provide for the "work" and "play" needs of the area's residents.

Land Use Principle 2.1, Commercial: Oversaturating an area with commercial zoning without the population-base needed to support it is most likely to result in sprawled vehicle-oriented commercial developments dotted around the community. Steer appropriate commercial land uses to walkable village areas before considering commercial zoning outside the villages.

Land Use Action Item 2.1.1, Commercial: Except for compelling public interests otherwise, do not undermine the creation of walkable villages by allocating commercial zoning outside of the walkable village areas ahead of market demands.

Land Use Action Item 2.1.2, Commercial: After applying an initial commercial zone to an identified village area, maintain a slight scarcity of commercial acreage. This scarcity will help motivate incoming commercial services to be located in the commercial villages. In turn, the congregation

of commercial services in village areas will result in a shared economic benefit for all of the village's businesses.

Land Use Principle 2.2, Commercial: In areas planned for mixed-use commercial, provide zoning or other regulatory tools that enable the creation of a community village that offers a wide variety of multi-family housing and commercial opportunities, and focuses on attractive building, site, and street design more than land uses.

Land Use Action Item 2.2.1, Commercial: Enable the creation of a mixed-use commercial regulatory tool in areas generally depicted in the Future Land Use Map. Consider using a formbased code to help shape the general appearance of buildings and provide appropriate street design requirements. Explore the form and function of each area during the small area planning specified in Community Character Action Item 2.1.1.

Land Use Action Item 2.2.2, Commercial: Ensure that residential development does not overwhelm or undermine future street-level commercial opportunities. Consider building setbacks for residential buildings that preserve street frontage for future street-level commercial buildings and uses.

Land Use Action Item 2.2.2, Commercial: Ensure development regulations provide for pedestrian priority in these areas. Design streets in a manner that signals to drivers that pedestrians are present and have priority use of the street. Ensure site plans provide efficient and direct pedestrian access to businesses and buildings from the street right-of-way.

Land Use Principle, 2.3, Commercial: In areas planned for vehicle-oriented commercial land uses, provide zoning or other regulatory tools that better support the creation of vehicle-oriented commercial opportunities, but still allow residential opportunities above the first story. Automobile oriented areas should not be designed as automobile dependent communities.

Land Use Action Item 2.3.1, Commercial: Enable the creation of vehicle-oriented commercial land uses in areas generally depicted in the Future Land Use Map. In concert with mixed-use commercial Land Use Action Item X.X.X, consider using a form-based code to help shape the general appearance of buildings and provide appropriate street design requirements. Explore the form and function of each area during the small area planning specified in Community Character Action Item 2.1.1.

Land Use Action Item 2.3.2, Commercial: Design streets in a manner that signals to drivers that pedestrians may be present. Balance the need for street thoroughfare efficiencies and pedestrian safety. Ensure site plans provide efficient and direct pedestrian access to businesses and buildings from the street right-of-way.

Land Use Principle, 2.4, Commercial: In areas planned for heavy commercial land uses, rezone properties to a commercial zone that supports the heaviest types of commerce in the industry. Heavy commercial may include retail operations, but it is also intended to provide a transitionary zone between vehicle-oriented commercial uses and light manufacturing uses. Most heavy commercial does not fit harmoniously next to mixed-use or multi-family housing.

Land Use Action Item 2.4.1, Commercial: Rezone properties depicted on the Future Land Use Map as heavy commercial to a commercial zone that supports the heaviest types of commerce in the industry.

Land Use Action Item 2.4.2, Commercial: Buffer heavy commercial from residential uses by utilizing natural or man-made features to create a hard edge between the two, or by placing a zone between them that can exist in harmony with both, such as an office or tech park, open space, or agriculture.

Land Use Goal <mark>3,</mark> Business, Tech, and Industry: As part of the County's economic growth strategy, the County will pursue options to bring basic sector jobs to the area. In appropriate locations, Weber County will strive to attract a diversity of basic sector jobs, including tech, innovation jobs, industrial, and manufacturing jobs.

Land Use Principle 3.1, Business, Tech, and Industry: Provide reasonable locations for basic sector jobs to be located. Encourage the creation of an industrial mega site and pursue opportunities to bring in techoriented jobs.

Land Use Action Item 3.1.1: Enable the creation of an industrial mega site west of 8300 West. Ensure adequacy of land use separations between industrial and manufacturing uses and residential and mixed-use commercial areas.

Land Use Action Item 3.1.2: Provide adequate locations for an office or tech park. As provided in Land Use Action Item X.X.X, Commercial, because of the quiet nature of an office or tech park, this use can buffer heavier commercial or industrial uses from residential area or mixed-use village areas.

Land Use Goal 4, Agriculture: Agricultural uses should be located in appropriate areas that are harmonious with adjacent land uses.

Land Use Principle 4.1, Agriculture: Areas planned for agricultural land uses should be land that is removed from sewer infrastructure, but are prime for agricultural pursuits.

Land Use Action Item 4.1.1, Agriculture: In areas planned for agriculture, the county should strive to encourage a lot or parcel to be no less than two acres.

Land Use Action Item 4.1.2, Agriculture: Larger lots or parcels should be encouraged by creating a transferable or purchasable development right overlay ordinance or similar program and applying it to land that is prime for agricultural crop production as opportunities arise.

Land Use Action Item 4.1.3, Agriculture: In tandem with Land Use Action Item 1.3.3, establish a program in which residential density can be increased if the developer purchases an agricultural conservation easement in areas shown on the future land use map as planned for agriculture. Establish the densities that will be authorized when creating the program and related ordinance.

Land Use Action Item 4.1.4, Agriculture: Where the agricultural protection area is depicted on the Future Land Use Map, the county should consider creating incentives to landowners for keeping the land in agricultural production and for keeping it contiguous to other agriculturally protected lands. Work with landowners to convert their agricultural protection areas to agricultural conservation areas. Encourage the creation of a local nonprofit land trust, or work with another existing land trust, to secure conservation easements on these parcels. When possible and practical, discourage residential development that interrupts the contiguity or potential contiguity of agricultural protections.

#### [Agricultural Protection Areas need to be added to the final Future Land Use Map]

Land Use Principle 4.2: Heavy and medium intensity agricultural uses should only be allowed in areas designated for agriculture on the Future Land Use Map, or as otherwise mapped during small-area planning specified in Community Character Action Item 2.1.1.

Land Use Action Item 4.2.1: Encourage new agricultural pursuits to be located in areas planned for agriculture.

Land Use Action Item 4.2.2: During small area planning, as provided in Community Character Item 2.1.1, identify with farm operators the lands that should be preserved for agricultural uses. In concert with Land Use Principle 5.1, pursue a transfer or purchase of development rights program

to permanently remove the density from the farmland and transfer it into village areas or other more appropriate areas.

Land Use Principle 4.3: Light agricultural uses should be encouraged and preserved in residential areas.

Land Use Action Item 4.3.1: Encourage and support the preservation of light agricultural uses in residential areas, provided the agricultural uses are operated and maintained in a manner that is keeping with the quiet peace and enjoyment of the area. This may include hobby farming and community gardens, but should not include agricultural uses that use chemical sprays, require night operations, or use equipment larger than is typical for a residential street lane.

Land Use Goal 5, Open Space: Provide for the health, well-being, and community character by fostering the creation of preservation, conservation, and appropriate maintenance of valuable open spaces.

Land Use Principle 5.1: Open spaces are an integral component of a healthy and well-balanced community that should be encouraged and supported.

Land Use Action Item 5.1.1: Encourage the grass-roots creation of a local land trust to purchase the development rights from a landowner's property, and place a permanent and perpetual nobuild easement on it.

Land Use Action Item 5.1.2: Create a transferable development rights program in which bonus densities are offered to a developer for purchasing development rights from a large landowner. Create a means of prioritizing lands most critical to protect.

Land Use Action Item 5.1.3: Continue to monitor the public's support for the creation of a special assessment tax to compensate farmers for not developing.

Land Use Principle 5.2: Open space areas within residential areas should be provided as a means of breaking up development, providing recreational opportunities, and enhancing visual aesthetics of a neighborhood. See also Parks and Recreation Principle 1.3 and applicable Parks and Recreation Action Items.

Land Use Principle 5.3: In tandem with Parks and Recreation [Goal/principle X], provide a regional parks and trails system along the Weber River. See Park and Recreation Goal X for more information.

Land Use Principle 5.4: Natural open lands should be preserved for their natural resources and support local wildlife.

Land Use Action Item 5.4.1: Support the use of floodplain areas as natural parks. Natural parks should remain predominantly native, but walkways, benches, interpretive signage, and other improvements that provide a public use benefit should be considered.

Land Use Action Item 5.4.2: Support the creation of a wetland preservation area in one or more of the parks to allow for wetland mitigation under Army Corps of Engineers requirements.

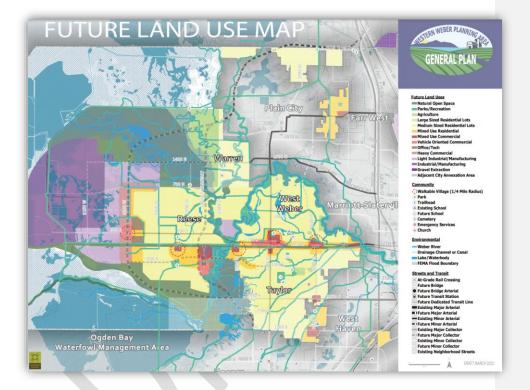
Land Use Action Item 5.4.3: Continue to support the preservation of the lakeshore area as an open space and wildlife habitat.

Land Use Goal 6, Mining and Minerals: See Goal X in Chapter 8, Environment and Resource Management Planning.

# Map X Unincorporated Western Weber Planning Area Overall Map

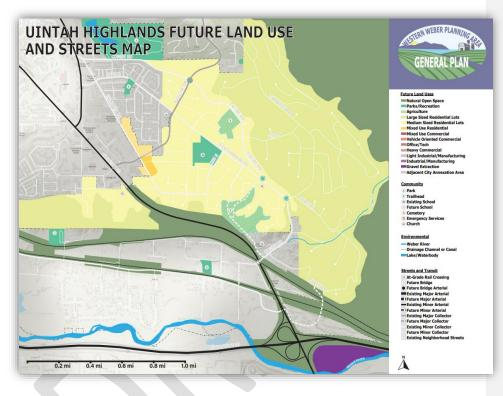
#### [Insert Map here]

Map X: West Central Weber Future Land Use Map



[This image is a placeholder. Final document will have a larger higher resolution map.]

Map X: Uintah Highlands Area Future Land Use Map



[This image is a placeholder. Final document will have a larger higher resolution map.]

# **Chapter 4: Demographics and Housing**

#### Vision

Vision: The residents of the Western Weber Planning Area recognize that housing attainability is essential to the stability of sustainable communities. Residents want housing options that provide for the housing needs and desires of a diverse, vibrant, and inclusive population. Residents recognize that current housing options and supply are so constrained that housing affordability is becoming unattainable for newer families that are less economically established, as well as the aging population that might be on fixed incomes. Housing choices should be attainable for people at various incomes, ages, and stages of life. Locating higher housing densities in close proximity to walkable village areas and better transportation options will help secure access to opportunities for many, and providing other areas in which medium and large-lot single-family neighborhoods can organically evolve will provide for the rest.

#### **Existing and Projected Conditions**

This chapter is intended to satisfy the State of Utah's requirement to provide a moderate income housing plan for the planning area.<sup>5</sup> It also provides a glance of the demographics of the planning area, as well as housing characteristics that go beyond the minimum moderate income housing provisions.

A county-wide review of existing conditions and projected trends can be found in Appendix 3C. A moderate income household is a household that earns 80 percent or less of the county's median household income.<sup>6</sup> Moderate income housing is housing that the moderate income household can afford. Affordability has been determined by industry standard to equal 30 percent or less of the annual household income. For the moderate income analysis in this chapter, the county's median household income was applied to the Western Weber Planning Area to discover the number of moderate income households and the availability of moderate income housing stock.

#### **Data Sources and Methods**

A typical and predictable method of analyzing demographics and housing data is by using specific geographic boundaries as designated by the U.S. Census Bureau. Unfortunately, there are not census designated geographies that isolate data for the Western Weber Planning Area or subarea therein. To analyze existing conditions and provide estimated projections that are specific to the geography of the planning area, a variety of sources must be used. Because each source has its own unique method of aggregating data, the data will have varying results when used together.

In addition to the unique challenges of not having specific census geography, the COVID-19 pandemic has created severe limitations in collecting complete and/or accurate information for the 2020 Census. Thus, when we rely on census data, it is data that comes from the American Community Survey.

Complicating data analysis further, the Wasatch Front area is in the midst of a housing supply shortage, which has caused housing prices to dramatically increase over the last few years. Combining old demographics and housing data with current conditions creates a wide degree of variance when attempting to project future trends. In an

<sup>5</sup> [Citation Needed]

<sup>6</sup> UCA 17-27a-103

attempt to adjust for this variance, the analysis herein applies a multiplier to both household income and housing values that better reflects the accuracy of existing conditions.

Nonetheless, the data presented in this chapter, however varied or incomplete as it may be, still provides valuable clues to the bigger picture of what has and will continue to occur in the area.

In part, population, household, and housing unit data for West Central Weber comes from the Wasatch Front Regional Council's Real Estate Market Model (REMM). This model uses a combination of county parcel data, U.S. Census Bureau data, and aerial imagery analysis and provides estimates for the exact geographies of West Central Weber and the Uintah Highlands.

In other part, this chapter uses parcel data created and managed by the Weber County Assessor's office.

And last, this chapter uses several census tracts to review growth trends.<sup>7</sup> Generally, these tracts include area within an adjacent city. If a city's trends and patterns are not similar to those of the unincorporated area, inclusion of it will skew the data to some degree.

Due to these data analysis constraints, none of the unincorporated islands spotted throughout the incorporated cities were included.

<sup>&</sup>lt;sup>7</sup> U.S. Census Bureau data presented here are for Census tracts 2104.03, 2104.04, and 2105.05 (2010 & 2020 geography)

# **Population Characteristics**

This section does not include the smaller islands of the Western Weber Planning Area that are interspersed among incorporated places.

# Population

# West Central Area

The population in West Central Weber has grown over recent years (Figure X). It grew about 39% between 2010 and 2020, compared to a 13% increase in the countywide population. In 2019, 3,944 people lived in this area, and estimates put 2022's population at 4,188, which is about 1.5 percent of Weber County's total population. If growth continues at this rate the area will have approximately 6,000 people by 2050. That would mark a 54% increase in 2019's population. It should be noted, however, that the neighboring West Haven City grew 81.6 percent between 2010 and 2022 estimates. Over this 12-year period West Haven City's population grew 8,504 people, adding approximately 700 new people per year. Given the recommended land use designations provided on Map X (future land use map) and their likeness to some of the land uses in West Haven City, and given that the characteristics of land in the West Central area are similar to those in West Central Weber population would result in a population of approximately 11,188 by 2032 (a 167 percent increase), and a population of approximately 30,788 by 2060.

[Insert here: Chart X West Central Weber Population Projections showing variance between existing linear growth trends versus trends found in adjacent city]

## Uintah Highlands Area

Population trends in Uintah Highlands follow a similar pattern (Figure X). In 2019, 1,832 people lived in this area, and estimates put 2022's population at 1,896. Growth is predicted to rise quickly, although not as rapidly as in West Central Weber. Uintah Highlands may grow to 2,400 people by 2050, a 30% increase from 2019.

Black

Pacific Is

Two or More Ra

[Insert here: Chart X Uintah Highlands Area Population Projections]

### **Race and Ethnicity**

As shown in Figure X, estimates indicate that 96.8% of West Central Weber's residents are White, and 4.6% identify as Hispanic or Latino of any race as of 2019. 7.5% of West Central Weber households were racial minorities in 2019.

### **Other Population Characteristics**

Table X shows additional population characteristics of both West Central Weber and Uintah Highlands, and compares them to

Weber County. West Central Weber had a median age of 34.8 years in 2019, compared to the countywide figure of 32.7. 6.6% of West Central Weber households consists of seniors living alone, compared to 8.4% for the entire county. 4.8% of West Central Weber households were headed by single parents in 2019. 21.1% of West Central Weber households were headed by single parents in 2019. 21.1% of West Central Weber households were cost-burdened in 2019, including 22.9% of renter households. The percentage of cost-burdened households declined from 27.5% in 2010 to 21.1% in 2019. Both West Central Weber and Uintah Highlands boast median household incomes above that of Weber County as a whole.

Table X: Additional Population Characteristics

Characteristic	West-central Weber Uintah Highlands		Weber County
Median Household Income (2019 \$'s)	\$77,463	\$74,331	\$67,244
% Cost Burdened Households	21%	24%	
% Cost Burdened Renter Households	23%	39%	
Median Age	34.8	32.7	
Average Household Size	2.84	2.54	2.97
% Single-Parent Households	4.8%	6.9%	
% 65+ Living Alone Households	6.6%	8.4%	
% Households with Children Under 18	47.3	39.6%	

Source: US Census Bureau: 2019 ACS 5-Year Estimates, Tables S0101, S1101, and DP02.

Numbers highlighted in pink come from the WFRC's Real Estate Market Model.

# Income Characteristics

Because state law requires the county's general plan to provide

# **Housing Characteristics**

# Tenure

As shown in Figure X, 78.2% of West Central Weber's occupied housing units were owner-occupied as of 2019, with a vacancy rate of 6.5%. West Central Weber's homeownership rate rose by 2.7% between 2010 and 2019.

# **Housing Types**

In 2019, based on data from the Wasatch Front Regional Council (2019 REMM), 100 percent of the total residential units in both West Central Weber and the Uintah Highlands area were detached single-family dwellings. This contrasts with that of the County,

which had 71.6% detached single-family dwellings and 19.6% multifamily dwellings in 2019.

# West Central Weber Housing Estimates

West Central Weber had an estimated 1,575 single-family dwellings in 2019. This is up from 1,318 in 2003. County Assessor data shows that the area currently has 1,719 single-family dwellings. It is projected that there will be 2,086 dwellings by 2050. However, as detailed in the population section of this chapter, it's reasonable to be watchful for much faster growth trends. If job growth and household size remains relatively constant in the area, then at some point in the future it's not unreasonable to foresee 150 to 250 new dwelling units added to the area annually. On a linear projection, this indicates that there may be as many as 5,700 to 9,500 dwelling units in West Central Weber by the year 2060.

15.4%

Commented [E1]:

Owner-Occupied
 Renter-Occupied

Vacant

78.2%

[Insert here: Chart X West Central Weber Housing Projections showing variance between existing linear growth trends versus trends found in adjacent city]

### **Uintah Highlands Area Housing Estimates**

The Uintah Highlands had an estimated 841 single-family dwellings in 2019. Most of the area has reached buildout. It is projected that there will be 907 dwellings by 2050.

#### Housing Costs

The median owner housing cost for the planning area was \$1,687 in 2019. This figure decreased from \$1,745 in 2010 (after adjusting for inflation). The median gross rent was \$923 in 2019 and \$789 in 2010 (after adjusting for inflation). Using the same methodology used in Table X, it can be estimated that in 2022 the median owner housing cost increased to \$2,922 and the median gross rent increased to \$1,123.

# **Housing Affordability**

A Rental Housing Affordability Gap Analysis for West Central Weber is shown in Table X. Due to limited availability of data, data in this table include parts of West Haven, Hooper, Marriott-Slaterville, and Plain City. Income ranges are based on Weber County's Area Median Household Income. Maximum affordable rents are assumed at 30% of Area Median Household Income. The third column indicates the number of households in each income bracket, followed by the number of rental units available within the income bracket. Column five is the difference between the number of households and the number of units available, indicating the surpluses or deficits of housing units for each income range.

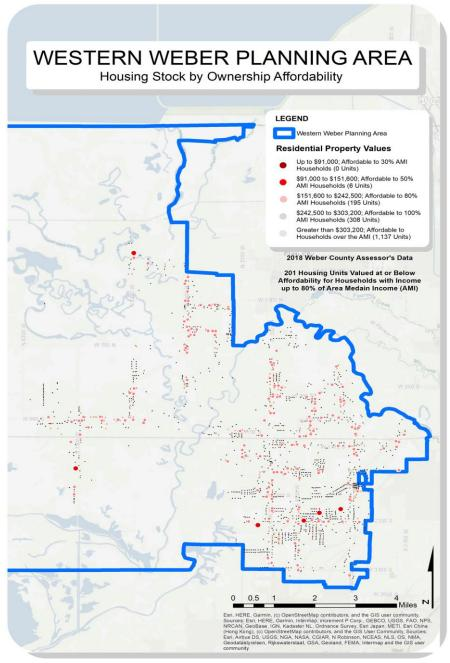
Income Range	Maximum Affordable Monthly Rent	# Households	# Rental Units Available at that Price	Surplus/Deficit of Units Available	
Less than 30% AMHI (\$11886)	\$297.00	43	49	6	
30%-50% AMHI (\$11886-\$19810)	\$495.00	71	78	7	
50%-80% AMHI (\$19810-\$31696)	\$792.00	93	275	182	
80%-100% AMHI (\$31696-\$39620)	\$991.00	114	389	275	
100%-125% AMHI (\$39620-\$49525)	\$1,238.00	158	107	-51	
> 125% AMHI (> \$49525)	> \$ 1238	634	214	-419	
Courses U.S. Consus Burgery (Tables, B25110, B25110, B25056) ACC 2010 5 years data					

Source: US Census Bureau (Tables: B25118, B25119, B25056) ACS 2019 5-year data

According to this analysis, there was a surplus of moderate, low, and very-low-income rental units relative to West Central Weber's household demographics. However, housing prices have increased rapidly since 2019, meaning that now in 2022, the community's affordable-housing surplus is likely smaller than this analysis indicates. There is a deficit of 470 units in the highest income brackets (>100% Area Median Household Income), meaning that 470 households must rent at a lower price despite being able to afford more, resulting in the highest income bracket consuming some of the surplus units in the lower-income brackets.

The map below shows affordable housing units from 2018 Weber County Assessor's Data based on area median income thresholds at the time.

**Commented [2]:** refer to multiplier on table on page 16



# **Goals, Principles & Implementation Actions**

# West Central Weber and Uintah Highlands Housing Goals:

Housing Goal 1: Support affordable homeownership and rental housing opportunities in West Central Weber.

Housing Principle 1.1: Locate a variety of housing opportunities within and near walkable village nodes and mixed use areas identified in the future land use map.

Housing Action Item 1.1.1: Encourage the development of low- to moderate-income multiplexes, townhomes, and other missing middle housing types within or near established cities, towns, and walkable village areas in order to balance housing opportunities with the protection of agricultural lands and open spaces. Support the Weber Housing Authority's role in developing mixed-use housing projects.<sup>8</sup>

**Housing Action Item 1.1.2:** Incorporate Residential Dwelling Units (RDUs) within walkable village areas to encourage mixed-use development with retail/commercial space at street level and residential units on the upper floor(s). This style of development lends itself to affordable housing prices and also locates moderate-income households within walkable distances to neighborhood amenities within the village/commercial areas, minimizing household transportation costs.<sup>9</sup>

Housing Action Item 1.1.3: Create an adaptive reuse policy to allow abandoned or underutilized non-residential buildings within or near established cities, towns, and village areas to be converted into mixed-use spaces with ground-floor commercial spaces and upper-floor(s) residential housing units.<sup>10 11</sup>

**Housing Action Item 1.1.4:** Work with Weber County, Weber Housing Authority, and other Weber County communities to create a Community Land Trust to provide below market homeownership opportunities for moderate-income buyers. The land is owned by the Trust but the homes or townhomes are owned by the individuals. This enables the community to facilitate a mix of homeownership opportunities within or near established cities, towns, and village areas while maintaining important greenfield areas. Because Community Land Trusts include a resale formula, the properties' affordability are maintained permanently.<sup>12</sup>

<sup>8</sup> State Code Moderate Income Housing Strategy 17-27a-403(2)(b)(ii)(V) Create or allow for, and reduce regulations related to, multifamily residential dwellings compatible in scale and form with detached single-family residential dwellings and located in walkable communities within residential or mixed-use zones.

<sup>10</sup> State Code Moderate Income Housing Strategy 17-27a-403(2)(b)(ii)(B) Demonstrate investment in the rehabilitation or expansion of infrastructure that facilitates the construction of moderate income housing.
<sup>11</sup> State Code Moderate Income Housing Strategy 17-27a-403(2)(b)(ii)(C) Demonstrate investment in the

rehabilitation of existing uninhabitable housing stock into moderate income housing;

<sup>12</sup> State Code Moderate Income Housing Strategy 17-27a-403(2)(b)(ii)(M) Demonstrate creation of, or participation in, a community land trust program for moderate income housing.

<sup>&</sup>lt;sup>9</sup> State Code Moderate Income Housing Strategy 17-27a-403(2)(b)(ii)(F) Zone or rezone for higher density or moderate income residential development in commercial or mixed-use zones near major transit investment corridors, commercial centers, or employment centers.

**Housing Action Item 1.1.5:** Adopt an inclusionary zoning ordinance that requires 10% of residential unit equivalents (reu) in one project to be affordable to 50% AMI or lower and 10% to be affordable to 80% AMI or lower. The ordinance can apply to certain project sizes. For developers to comply, incentives or bonuses are needed. This strategy is most popular in areas with more intense development ability, which makes it compatible with the community's desire to provide more options in neighborhood nodes and avoiding "too small to farm, too large to mow" sprawl in current greenfield areas.<sup>13</sup>

**Tool:** The <u>Housing Location Explorer</u> maintained by WFRC can be used to identify potential locations for housing options based on access to factors such as transportation, education, jobs, and healthcare.

Housing Goal 2: Provide housing choices in neighborhoods that will allow residents with a variety of incomes and at different stages of life to live in West Central Weber.

Housing Principle 2.1: Encourage residential development projects to incorporate a mix of housing sizes, types, and prices while aligning with neighborhood design standards and supporting community sustainability.

**Housing Action Item 2.1.1:** Revise Cluster and PRUD ordinances to require a variety of housing types in development projects larger than 10 acres. Monitor this number and price variability in development projects to determine whether it is either overly burdensome on the development community or impractical in achieving the desired outcome of a mix of available housing types and price ranges, and adjust the unit threshold as necessary based on the location of the development in relation to the future land use map.

Housing Action Item 2.1.2: Create a workforce/employer-assisted housing program in the areas near large employment centers, to provide a mix of affordable housing opportunities near peoples' jobs.

Housing Action Item 2.1.3: Adopt aging-in-place design principle requirements for mixed housing types.

**Housing Action Item 2.1.4:** Support rural living in the agriculture and large-sized residential lot designations in the future land use map.

Housing Principle 2.2: Create affordable housing opportunities in West Central Weber County by allowing and encouraging accessory dwelling units.

Housing Action Item 2.2.1: Provide ordinances that ease regulations for accessory dwelling units.<sup>14</sup>

<sup>&</sup>lt;sup>13</sup> State Code Moderate Income Housing Strategy 17-27a-403(2)(b)(ii)(X) Demonstrate implementation of any other program or strategy to address the housing needs of residents of the municipality who earn less than 80% of the area median income, including the dedication of a local funding source to moderate income housing or the adoption of a land use ordinance that requires 10% or more of new residential development in a residential zone be dedicated to moderate income housing.

<sup>&</sup>lt;sup>14</sup> State Code Moderate Income Housing Strategy 17-27a-403(2)(b)(ii)(E) Create or allow for, and reduce regulations related to, internal or detached accessory dwelling units in residential zones.

Housing Goal 3: Maintain the quality of existing single-family and multi-family housing stock.

Housing Principle 3.1: Existing housing stock is important to meeting community needs and also part of community character.

Housing Action Item 3.1.1: Support the Weber Housing Authority in re-establishing an emergency home repair program to assist in housing maintenance for moderate to low income homeowners.

Housing Action Item 3.1.2: Develop and adopt design standards for commercial centers, multifamily housing, and mixed use communities.

**Housing Goal 4:** Continually track and understand existing housing conditions, including market data and barriers over time for all housing sectors, to assure prioritization and implementation in compliance with the moderate income housing plan.

**Housing Principle 4.1:** Decisions about housing policies should be informed by data, increasing transparency and accountability.

**Housing Action Item 4.1.1:** Update and or put in place the necessary tools enabling the community to track the: 1) mix of existing housing stock, 2) the condition of existing housing stock, 3) delivery of existing housing education made available to the public, 4) the availability of local resources enabling single and multi – family rehabilitation and or new construction which facilitates access and affordability for special needs populations, and 5) the uses of land and how they change over time.

Housing Action Item 4.1.2: Survey how other communities track their housing stock in order to understand efficient and effective ways to track housing stock and conditions in unincorporated Weber County.

**Housing Action Item 4.1.3:** Conduct a housing barriers analysis as part of the two-year update of the moderate-income housing plan. Coordinate this effort with the Weber Housing Authority.

**Tool:** The <u>Housing Unit Inventory Explorer</u> maintained by WFRC can be used to track the mix of existing housing stock.

## County-wide housing Goals:

<u>Collaboration of Housing Goals</u>: continue to have collaboration between Weber County and the cities within the county to accomplish common housing needs and goals.

<u>Single Family Housing Goals</u>: preserve existing housing stock and conduct infill development as a primary focus; work with local jurisdictions to develop new outreach materials for rehabilitation; explore partnerships to leverage available resources to expand program impact via Home Depot 203K, financial institutions, foundations and municipal funding strategies and create a Volunteer Service Programs; and map future infill and re-use sites.

<u>Multi-Family Housing Goals</u>: Promote Fair Share Housing and work on geographic de-concentration and project set asides to address future demand/needs for housing affordable to households at 30 percent of AMI and seek to collectively support applications and provide funding for priority community-wide housing

development activities to meet future market demand and identify priority projects for next one to five years for households at 40 to 80 percent of AMI.

<u>Miscellaneous Additional Goals</u>: Utilize collaboration and sustainability as a driving implementation force; conduct housing dispersion, commercial centers and land use mapping for Master Planning analysis; use life-cycle philosophy; conduct roof-top surveys; establish educational resources in English and Spanish hosted centrally by Weber County Housing Authority; use a "put a face on it" strategy as a community education and marketing campaign; jointly sponsor education initiatives through local municipal councils; consider implementation of Good Landlord Program and seek to monitor market data and barriers over time for all housing sectors to assure prioritization and implementation in keeping with moderate income housing plan compliance every two years.

7

# **Chapter 5: Transportation**

# Vision

The Western Weber transportation network will serve and reinforce the land use and community character vision for the area, supporting careful and deliberate growth while preserving and complementing the area's agricultural places. To create this balance, the envisioned transportation network will emphasize compact and orderly growth, matching available infrastructure. It will serve the growing communities' need to access the region through a series of multi-modal corridors connecting the Western Weber area to the rest of the Wasatch Front. The transportation network vision emphasizes the connectivity of streets at all levels, reducing overdependence on a select few corridors. An associated part of this connectivity is strategically crossing the barriers of railroads and the Weber River. Finally, the vision seeks to create opportunities for residents to use other transportation modes besides driving by supporting compact communities and designing streets on a human scale.

# **Existing and Projected Conditions**

The existing Western Weber transportation network is currently based on a series of street corridors connecting communities to one another and the rest of the urbanized Wasatch Front. At the time of the writing of this plan, none of these corridors are significant traffic carriers compared to streets in other jurisdictions.

The dominant mode of travel is by automobile. All of its major corridors – whether 12th Street, 4700 West, 2550 South, or 8300 West – have a capacity that is greater than the typical current demand. Based on current trends, the Wasatch Front Regional Council is projecting a traffic increase of up to 166 percent by 2050. At this rate, with modest safety improvements such as installation of shoulders, most corridors project to remain under capacity. However, because this projection is based on current over all Weber County trends, and not localized growth trends or new growth trends that may result with the implementation of this plan, greater capacity consideration should be given to each major street corridor.

With the exception of some newer subdivision streets, most streets in the planning area were designed and constructed to support only automobile traffic, and therefore predominantly exclude use by the none-driver population. As the population grows, new street infrastructure and street upgrades should consider streets for all users, not only streets for drivers.

A major east\west Union Pacific Railroad corridor passes through both West Central Weber and the Uintah Highlands area. At the time of the writing of this plan, the rail lines in these communities are pass-throughs, with the exception of a rarely used spur that connects to the industrial area in the far western extents of West Central Weber. The permanence of this rail corridor presents both opportunities and challenges. Careful corridor planning can help offset the challenges and accentuate the opportunities.

# **Streets**

The land use and community character visions emphasizes a thoughtfully planned series of compact, smaller-lot communities. This vision requires a transportation network that is interconnected at all levels and produces a balance between human-scale environments and a range of transportation options to access the greater Wasatch Front region.

Future street alignment for arterial and collector streets should be planned well in advance of new development in order to provide an orderly connection to and throughout the communities. Much of Weber County's street network has been planned and constructed on a grid pattern similar to other historic pioneer communities along the Wasatch Front. Utilizing the grid pattern for the general placement of arterial and collector streets will provide predictable street continuity which will result in more efficient driving patterns, cut down on vehicle miles traveled, and in turn, help reduce potential congestion and reduce emissions. See Map X Street and Transit to review the planned arterial and collector grid network.

Except for the 1200 South/900 South corridor west of 4700 West, which was recently upgraded by Weber County to a three lane corridor with shoulders, all of the other collector street corridors are currently basic two-lane rural roads, with little to no active transportation infrastructure or shoulder space.

The following streets are specifically called out herein due to their current significance to the community, but as the community grows, other streets not on this list will need to be considered similarly.

# 1200 South/900 South Corridor

The most prominent street in the area is the 1200 South/900 South corridor (S.R. 39), which connects the area to and from the urbanized Wasatch Front and the regional I-15 spine.

The 12<sup>th</sup> Street corridor (S.R. 39) is the Western Weber area's primary east-west artery. Its central location, land use plans for mixed-use centers, its link to both I-15 and Ogden, and its inclusion in the state highway network points toward a major role for this corridor in moving people from Western Weber to the Wasatch Front transportation and population spine. A widening to five lanes west to 4700 West is planned as part of the Regional Transportation Plan. As such, the corridor should be highly multi-modal, with enough vehicle capacity, and with pedestrian and other active transportation mobility facilities separated from the moving vehicle traffic. The possibility for long-term transit service along this corridor should be pursued.

### 1800/1600 South Corridor

The 1800/1600 South corridor is currently a minor/collector level road but it figures strongly into the future land use vision, as a "Main Street" for planned developments and activity centers, especially west of the Weber River, as well as a secondary east-west corridor for the central part of the Western Weber planning area. From 4700 West and westward the 1800/1600 corridor can be a new major freight and people mover. East of 4700 West, 1800 should continue to be maintained as a major collector for residential neighborhoods.

Where this corridor crosses the Weber River will be critical to land development patterns in the area and to the protection of the floodplain of the River. There is some desire amongst residents and landowners on the east side of the river to keep the corridor straight along the 1800 South alignment, however, there are others on the west side of the river that desire 1800 to swing north to 1600 to cross the river, then make its way southward back to the 1800 alignment west of North Legacy Highway. The curvature of the river and existing floodplain boundaries show that crossing the river at 1600 South might be more prudent than crossing at 1800 South, but at the time of the street's design and right-of-way acquisition, careful consideration should be given to both alternatives.

### 2550 South Corridor

The 2550 South corridor is a key east-west link in the southern part of West Central Weber. Traffic is not projected to increase to the levels of other east-west corridors but it will become more important as it will connect to a new I-15 interchange on the east, and will extend to the future North Legacy Highway Corridor on the west. The Wasatch Front Regional Council's Regional Transportation Plan (RTP) envisions operational improvements to the roadway and bike facility improvements.

# 4700 West Corridor

The 4700 West corridor (S.R. 134) is the primary existing north-south artery for the Western Weber area. While it does not form a spine for the planned activity centers like 1200/1150/900 South, it links the core of Western Weber with other communities – Plain City and Hooper and beyond. In the future, the North Legacy Highway Corridor can fulfill some of the north-south regional traffic role, which projects to limit the traffic growth on 4700 West – creating the opportunity to shape this corridor as a slower, more neighborhood-oriented street.

#### 3500 West Corridor

Given the existing railroad crossing on 3500 West near 1200 South, it is likely that the 3500 West/3600 West corridor will also become a critical north/south connection between Marriott Slaterville and Plain City on the north, and West Haven on the South.

# North Legacy Highway Corridor

The North Legacy Highway corridor is planned to be an additional link in the area, looping through the area up to the I-15 corridor further north.

The North Legacy Highway is a planned highway providing an extension of the West Davis/Legacy Highway system into the northern part of the Wasatch Front. It is intended to provide mobility for north-south vehicle travel in growing areas several miles removed from I-15. The portion of this project that connects from the south to 900 South corridor has been recently moved to Phase 1 on the Wasatch Front's Regional Transportation Plan, which means it could potentially be funded and constructed within the next 10 years. Construction of the segment that runs north of 900 South is likely to be decades away.

# 8300 West Corridor

The 8300 West corridor is currently a small road west of the existing agricultural and residential area of Western Weber, but this corridor figures strongly into the future roadway network and access to future industrial, office, and commercial development planned for the far western part of Western Weber. The corridor width of a major arterial should be planned and preserved along this corridor.

### Local Streets

Local streets have been built over time to access homes and agricultural properties. This network has evolved organically from farms access roads to paved public streets, and is a mix of relatively long, straight or looping farm roads and cul-de-sac streets built off them. Appendix X shows a future street map for most street types based on the grid network. It shows a through-street approximately every other block. Although streets in-between are preplanned, they should provide for good network connectivity and should limit dead-end/cul-de-sac streets. If the street is a residential street, traffic calming measures should be implemented to provide for residential speeds, as also illustrated in Appendix X.

#### Active Transportation

As mentioned in Chapter 3: Land Use, when a community is designed to focus transportation resources only on vehicles, then the residents of that community are only given one safe choice.

Strong pathway and trail connectivity contemplates that human nature leads people to find paths of least resistance. Most American suburbs for the last 60 years were designed this way, and this design has resulted in an overdependence on automobiles. In turn, the number of vehicles per household has dramatically increased, the number of vehicle trips per household has increased, and the number of vehicle miles traveled has increased. This has substantially contributed to poor air quality in many urbanized areas; more so along the Wasatch Front because of the naturally occurring winter temperature inversion phenomenon caused by the surrounding mountains.

When a community is built prioritizing automobiles, then people will primarily use their automobiles. When communities are designed for people, then more transportation opportunities arise that provide better motivation for people to connect without always necessitating an automobile.

Likewise, because people try to find paths of least resistance, pathway and trail planning should plan paths that are as direct and efficient as they are accessible. While meandering paths can be attractive, they do not provide efficient connections and therefore will only be used by folks looking for leisure or recreational opportunities. An efficient pathway network provides for both transportation users and recreation users. Pathway connectivity should occur more frequently than street connectivity.

#### Transit

At the time of the writing of this plan, there is no transit service in any part of the planning area. The Union Pacific rail line, however, provides an opportunity for future adjacent fixed rail or bus rapid transit. This may help create transit oriented villages along the 1200/900 and 1800/1600 street corridors.

Heavy commuter rail stations are located in Ogden City and Roy City. These stations are the only commuter rail accesses that serve the planning area. The commuter rail connects Weber County to other southward communities, as far south as Provo City. With one transfer to light rail, the commuter rail connects the community to the Salt Lake International Airport.

### **Air Travel**

Ogden Hinckley Airport, located within Ogden City has historically provided intermittent commercial airline services. It has had a difficult time keeping ongoing commercial airlines services. The existing runways are not long enough to support use by large jets, and the airport's land is constrained by existing streets, rail lines, and Interstate 15. There is little opportunity to create more runway length without extensive infrastructure investments.

The 8,000 acres of industrial land west of 8300 West, and its proximity to the proposed North Legacy Freeway, provides the County with an opportunity to invest in a new airport at a time the market will support it. If the County is interested in eventually locating a new airport in this area, the land should be preserved in advance in a manner that will facilitate the new airport's creation. Placing an airport in the industrial area will enhance freight-movement opportunities and open new people moving opportunities as the population grows. At least 2,500 acres should be preserved in a configuration that supports a 14,000 foot long or greater runway.

### **Rail and River Crossings**

The Union Pacific (UP) railroad and the Weber River present barriers to getting around the area, making bridge and crossing improvements critical. UP has made it clear that to expand crossings or create new crossings would mean closing two to five existing crossings. UDOT has state jurisdiction over railroad and river bridges. So, planning and implementing these crossings must be a collaborative, coordinated effort.

There is currently a public at-grade railroad crossing on 2900 West, 3500 West, 4700 West, 5100 West, and 7500 West. There is also an at-grade crossing at 10100 West that the county maintains is a public crossing, but Union Pacific has signed it as a private crossing. Weber County owns a public right-of-way up to the tracks on both sides. There is an at-grade private crossing at 5900 West and 5500 West. There was an at-grade crossing at 4300 West at some point in the past, but has since been removed due to safety concerns. Weber County still owns the right-of-way on both sides of the tracks.

Street infrastructure currently crosses the Weber River twice on the 12<sup>th</sup> Street corridor, one at approximately 2300 West, and the other at approximately 5600 West. The only other crossing is 4700 West at approximately 1100 North.

# **Goals, Principles & Implementation Actions**

Transportation Goal 1: Consistent with and Use Gool 2, ensure the transportation network is designed and implemented in a smart growth manner in tandem with population increases and installation of new or higher intensity land uses.

Transportation Principle 1.1: Ensure infrastructure keeps pace with growth rather than stimulating leapfrog development patterns.

Transportation Principle 1.3: Provide efficient regional street access.

Transportation Action Item 1.3.1: Locate and design new development with direct, redundant, and multi-modal access to major corridors.

Transportation Goal 2: Create street infrastructure that enhances and showcases the community's character through a careful balance between traffic efficiencies and multi-modal design and aesthetics.

**Transportation Principle 2.1:** Collaborate with the Utah Department of Transportation to provide streets that balance best regional transportation outcomes with best local community outcomes, as emphasized in the Community Character and Land Use chapters of this plan.

**Transportation Action Item 2.1.1:** Collaborate with and anticipate the needs of the Utah Department of Transportation. In the event their objectives are at odds with the desired outcomes of this plan, coordinate and communicate the needs of the community and press for prioritizing community place-making.

**Transportation Action Item 2.1.2:** Collaborate with the Utah Department of Transportation to design "main street" standards that can be implemented to enhance the planned multi-modal villages in West Central Weber.

**Transportation Action Item 2.1.3:** When appropriate, encourage UDOT to take over the east/west street corridors that link I-15 and North Legacy Highway, as well as other arterial or collector streets that provide essential regional highway interconnectivity.

**Transportation Principle 2.2:** Ensure that the Utah Department of Transportation provides the southern neighborhoods of Uintah Highlands with egress at Combe Drive and Highway 89, or other satisfactory southern egress.

**Transportation Action Item 2.2.1:** During reconstruction of Highway 89, ensure that UDOT prioritizes the connection of Combe drive to Highway 89, and maintains the neighborhood's egress for Combe Drive traffic that is headed both northbound and southbound on Highway 89.

**Transportation Action Item 2.2.2:** In lieu of Transportation Action Item 2.2.1, collaborate with UDOT to consider alternatives that offer the same effect. See Maps X-Y for possible alternatives.

**Transportation Principle 2.3:** Support the creation of limited access arterial and collector streets through single family residential neighborhoods. Promote artistic styling of landscaping, walls/fences, street art, and other points of interest along all arterial and collector corridors to prevent bland and characterless street corridors.

**Transportation Action Item 2.3.1:** Minimize or prohibit new single-family driveways from providing direct access onto streets that are designated as arterial or collector streets on Map X: Streets and Transit Map. Where single-family lots are allowed, encourage or require lots to rear onto the corridor without direct access from the corridor. Consolidate access by means of other residential streets or shared driveways. Amend County ordinances to provide for this.

Transportation Action Item 2.3.2: During small area planning, as provided in <u>Community Character</u> XYZ, create a design theme for each corridor that provides for the artistic styling of landscaping, walls/fences, street art, and other points of interest. Require adjacent developers to install the aesthetic improvements at the time they install their development(s).

Transportation Principle 2.4: Ensure all arterial and collector streets have parallel active transportation infrastructure.

**Transportation Action Item 2.4.1:** Work with the Utah Department of Transportation to ensure that all limited access freeways provide an off-freeway multi-use paved active transportation pathway. This pathway should have limited points of vehicle conflict by use of tunnels and bridges under or over cross-streets.

Transportation Action Item 2.4.2: As development occurs along minor arterial or collector streets, require developers to install a street-separated multi-use paved pathway on at least one side of

the street. Modify impact fee analysis and plans to provide funding to connect these developerinstalled pathway segments to meaningful community connections. If a pathway is or will be installed on only one side of the street, priority should be given to the north and east sides of the street to ensure optimal sun exposure during winter months, unless the context of the street and/or other nearby infrastructure merits otherwise.

Transportation Action Item 2.4.3: Modify street standards to ensure that where a pathway is not or will not be located adjacent to a street, a sidewalk that is at least five feet wide is installed.

**Transportation Action Item 2.4.4:** Provide a paved shoulder along all nonresidential streets that contains a marked bike lane. Consider doing the same for higher-use major residential streets.

# Transportation Goal 3: Provide well-planned transportation corridors that are sensitive to the context of the existing and future needs of the area around them.

**Transportation Principle 3.1:** In areas that are predominantly residential or rural, adopt a street cross section that pays tribute to the design of streets in rural areas, while also providing for the complete transportation needs of all users.

**Transportation Action Item 3.1.1:** Modify street standards to avoid the use of curb and gutter wherever subsurface groundwater levels will allow. Use xeriscape drainage swales for low-impact storm water flows. See Appendix X for an example of an appropriate cross section.

**Transportation Action Item 3.1.2:** As new development occurs, require the developer to install the new "rural" street design provided in Transportation Action Item 3.1.1.

**Transportation Principle 3.2:** In all village areas and areas that will have higher density housing, provide street cross-section designs that are multimodal and support and emphasize pedestrian priority. While these communities will likely be predominantly automobile oriented for the foreseeable future, they should be planned so as not to be automobile dependent.

**Transportation Action Item 3.2.1:** Adapt street design to mixed-use town center context at village intersections. Install turn pockets, bulb-outs, traffic calming, and pedestrian and bicycle crossings in a manner that offers enhanced pedestrian safety and provides all users with the sense of pedestrian priority.

**Transportation Principle 3.3:** Support the creation of the North Legacy Highway Corridor as primary artery for vehicle and freight trips to and from the area west of the Weber River, alleviating traffic pressure on other corridors.

**Transportation Action Item 3.3.1:** Pursue opportunities to expedite the installation of the corridor from the south up to 900 South to help offset the truck traffic that will result from the creation of the industrial mega site west of 8300 West.

**Transportation Action Item 3.3.2:** As development occurs, preserve a 230-foot right of way width for the entire highway corridor. Ensure any cross-street installed prior to the installation of the highway provides sufficient right-of-way to facilitate needed crossings or interchanges.

**Transportation Action Item 3.3.3:** Collaborate with the Utah Department of Transportation to realign the proposed highway as depicted on Map X: Streets and Transit.

**Transportation Action Item 3.3.4:** As the corridor is installed, work with the Utah Department of Transportation to mitigate the barrier it will create between communities.

**Transportation Action Item 3.3.5:** The corridor should be designed to be context-sensitive as it passes through the village center planned at or around the 1600/1800 South intersection.

**Transportation Principle 3.4:** Provide a multi-modal main corridor along the 12<sup>th</sup> street and 1800/1600 South corridors that connect a string of village centers directly to the urbanized Wasatch Front.

**Transportation Action Item 3.4.1:** When streets are widening, extended, or lanes added, balance traffic efficiencies with the community's future need for active transportation, pedestrian safety, neighborhood connectivity, and sense of place. Mitigate the creation of community barriers resulting from the street(s). Ensure enough right-of-way width is acquired to achieve these objectives.

**Transportation Action Item 3.4.2:** Anticipate and seek appropriate transit opportunities to link people along these corridors and regional destinations, as provided in **Transportation Goal X.** 

**Transportation Action Item 3.4.3:** Take advantage of the opportunity to create a 21st century minor arterial street on that part of the 1800/1600 South corridor that is west of 4700 West. Ensure it is designed at the human scale, provides multi-modal opportunities, pays tribute to the agricultural character of the area but supports compact walkable places. Consider funding mechanisms that will not be a tax burden on existing property owners.

**Transportation Action Item 3.4.4:** Along the 1800/1600 South corridor, support the planned new link through West Haven that connects the existing 1800 South directly to 2100 South (Wilson Lane), giving a direct access to the I-15 interchange.

Transportation Principle 3.5: Provide an 8300 West corridor that will serve residential, freight, commercial, and employment access to points north and south. Preserve sufficient right-of-way to later create limited access freeway loop to and from the North Legacy Highway.

**Transportation Action Item 3.5.1:** Establish primary industrial and freight access by creating a loop to Wasatch Front transportation spine to north and south via North Legacy Highway Corridor. Preserve at least 230 feet of width for this corridor for the possible future conversion to a limited access freeway.

**Transportation Action Item 3.5.2:** Initially, design 8300 West to support walkable commercial and office development. Consider creating two one-way streets that anchor the edge of the right-of-way on both sides, with a large landscaped parkway between the two. When the street merits a limit access freeway, utilize the landscaped parkway area for the freeway travel lanes.

**Transportation Principle 3.6:** The 3500/3600 West corridor is an important north-south corridor that can link West Haven to Plain City.

**Transportation Action Item 3.6.1:** Ensure that as development occurs, 3600 West is widened to an appropriate and safe standard.

**Transportation Action Item 3.6.2:** As development occurs, ensure dedication of 3600 West is received from the developer to extend it to the Weber River. Collaborate with Marriott Slaterville and Plain City to build consensus on its alignment and connection to and through each.

## Transportation Goal 4: Plan, design, and build connected street and pathway networks.

**Transportation Principle 4.1:** Generally, establish a regular, connected network of collector streets at quarter section (half-mile) lines.

**Transportation Principle 4.2:** Follow the basic principles for street and pathway connectivity – connected streets, frequent intersections, and small blocks

#### Transportation Principle 4.3: Create connected streets for all land use contexts

Transportation Action Item 4.3.1: Use a series of street and pathway network typologies to guide and promote connected networks for different land use contexts. Larger lot residential, smaller lot

residential, and commercial areas will need to have different size blocks and style of street networks – but they can all be connected. These typologies can be flexibly applied depending on the type of land use and lots sizes developed. See Appendix X for more information.

Transportation Action Item 4.3.2: Continue to support connectivity incentivized subdivisions by offering smaller lot sizes as a bonus for good connections, as provided in Land Use Action Item X.

**Transportation Action Item 4.3.3:** Create density incentives to encourage private landowners to cooperate with each other for the planning of future street infrastructure connectivity. Provide for this by amending small area plans, as provided in **Community Character XYZ**, as part of the development approval.

### Transportation Goal 5: Connect communities and transportation infrastructure across permanent barriers.

**Transportation Principle 5.1:** Provide for critical vehicle, transit, and active transportation crossings of the Union Pacific rail line.

Transportation Action Item 5.1.1: Collaborate with the Utah Department of Transportation, as the state's rail road crossing authority, to provide essential rail road crossings.

**Transportation Action Item 5.1.2:** Pursue funding for bridge infrastructure to cross the rail road where denoted on the Map X: Streets and Transit Map, and where otherwise specified in this plan or where deemed appropriate by the County Commission.

**Transportation Action Item 5.1.3:** Consider bridging other existing at-grade crossings, where appropriate. When bridging an existing crossing, work with the rail road to retain the opportunity to place a new at-grade crossing elsewhere.

**Transportation Action Item 5.1.4:** When approving new development, ensure alternative means of egress are provided that will not result in significantly more traffic for at-grade crossings.

Transportation Goal 6: While vehicle travel is important, the transportation network should be designed and constructed for all people, not just those in a private vehicle.

Transportation Principle 6.1: Create human-scale street infrastructure with active transportation facilities along all street types.

Transportation Action Item 6.1.1: Accommodate accessibility under the Americans with Disabilities Act.

Transportation Action Item 6.1.2: Ensure safe street crossings and intersections.

**Transportation Principle 6.2:** Design and build streets to complement their community context – whether agriculture, large lot residential, medium-lot residential, town centers, or open space.

Transportation Action Item 6.2.1: Use a series of street and pathway network typologies to guide and promote connected networks for different land use contexts.

**Transportation Action Item 6.2.2:** Establish a system of guidance for how street design can adapt to context while achieving the other Transportation Goals and Principles of connectivity, human scale, compact and orderly growth and regional access.

Transportation Principle 6.3: Integrate recreation trails into the active transportation network (see Map X: Parks and Recreation Map).

Transportation Goal 7: Support transit corridors that connect village areas and commercial/industrial areas with the greater urbanized Wasatch Front.

**Transportation Principle 7.1:** Utilize the existing rail corridor, or area immediately adjacent to it, to preserve space for future light rail transit.

**Transportation Action Item 7.1.1:** As development occurs along the Union Pacific rail corridor, ensure 60-foot wide right-of-way is exacted from the developer for future light rail. Explore with adjacent cities how this transit corridor can efficiently connect to the Ogden transit station.

**Transportation Action Item 7.1.2:** As the area's population grows, work with the Utah Department of Transportation and the Utah Transit Authority to provide permanent transit facilities within this right of way.

**Transportation Action Item 7.1.3:** Work with the Utah Department of Transportation, Utah Transit Authority, and Union Pacific Rail Road to provide frequent pedestrian bridges over the Union Pacific Rail Road to connect transit stations on the south side of Union Pacific's rail line to commercial and residential areas on the north.

**Transportation Action Item 7.1.4:** Until permanent transit facilities are constructed, utilize this public right-of-way as an active transportation right-of-way. Pursue the installation of the pedestrian bridges mentioned in **Transportation Action Item 6.1.3** to provide safe crossing across the Union Pacific rail line from the 12<sup>th</sup> street corridor to the north.

Transportation Action Item 7.1.5: Plan for future transit oriented development along this corridor.

**Transportation Action Item 7.1.6:** If an airport is supported in the planning area, preserve a transit corridor to the future airport property.

# Transportation Goal 8: Provide for a new commercial and freight airport in the planning area.

Transportation Principle 8.1: Plan for a new airport west of 8300 West.

**Transportation Action Item 8.1.1:** Conduct an airport facilities analysis to determine the best location and configuration of runways and other airport facilities. Based on the results, select a site and preserve it until the market will support a new airport.

**Transportation Action Item 8.1.2:** Conduct a market analysis to determine at what point the market will support the creation of a new airport.

# Transportation Goal 9: In the Uintah Highlands, provide for better infrastructure completion and connectivity.

**Transportation Principle 9.1:** Provide better street connections when remaining undeveloped or underdeveloped parcels are developed.

**Transportation Action Item 9.1.1**: In the event **Parks and Recreation Action Item X** is not successful, implement street connectivity during the development of vacant parcels based on conceptual connections of Maps X-Z. Consider alternate connections as well.

Transportation Principle 9.2: Provide better safety support for all users of Combe Drive.

**Transportation Action Item 9.2.1:** Create a multi-use street-side pathway that runs the length of Combe Drive. Coordinate with Uintah City and South Ogden City to execute.

**Transportation Action Item 9.2.2:** At blind intersections, install fourway stops to calm traffic and speeds. Install a user-activated Rapid Flashing Beacon System for the intersections of Combe Drive and 5950 South and Regency Drive, or where pedestrian crossing sight distance is otherwise limited (see Maps X-Y).

Commented [E3]: Preservation of lands for parks.

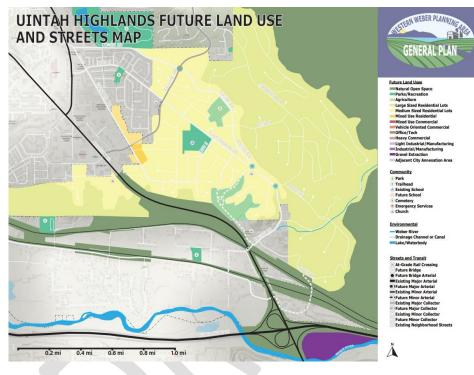
Commented [E4]: Insert image of rapid flashing beacon

Transportation Principle 9.3: Complete missing pedestrian and curbing infrastructure.

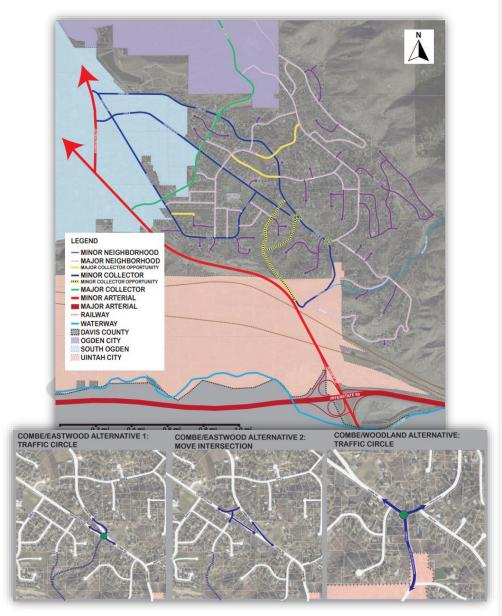
**Transportation Action Item 9.3.1:** Install missing sidewalk and curb and gutter segments along all streets west of Combe Drive (see Appendix X for more information).

# Maps

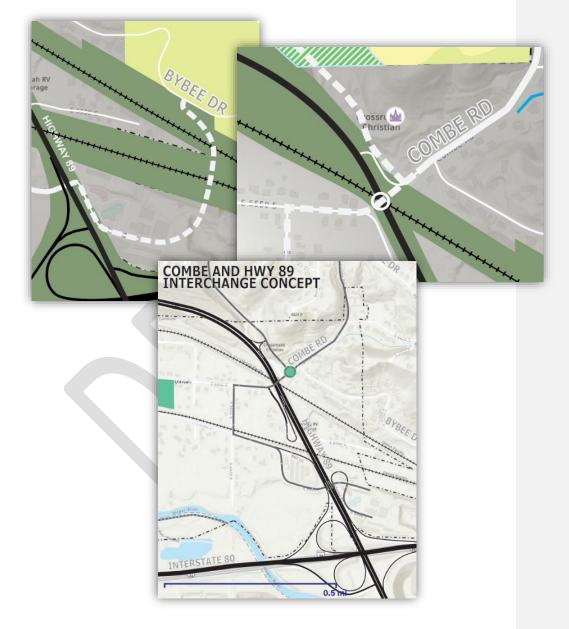
Map X: Uintah Highlands Street Map.



Maps X-Z: Uintah Highlands Connectivity Opportunities.



Map X: Uintah Highlands Potential Highway 89 Connection Alternatives



Map X: Uintah Highlands Proposed Combe Drive Streetside Pathway

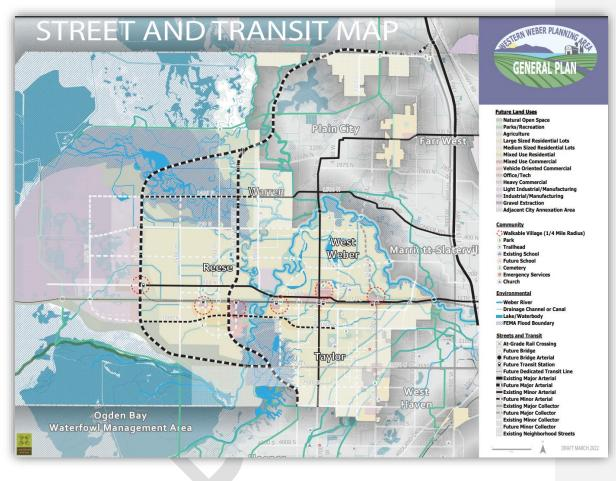


Map X: Uintah Highlands Proposed Streetside Pathways and Intersection Safety Improvements

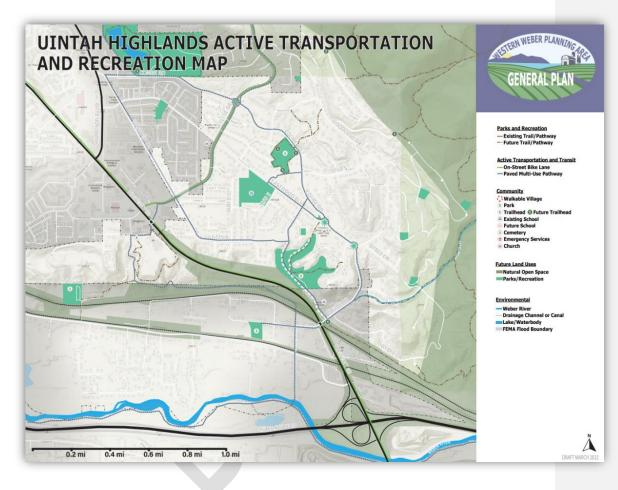


Pathway Street Crossing with Rapid Flashing LED Beacons

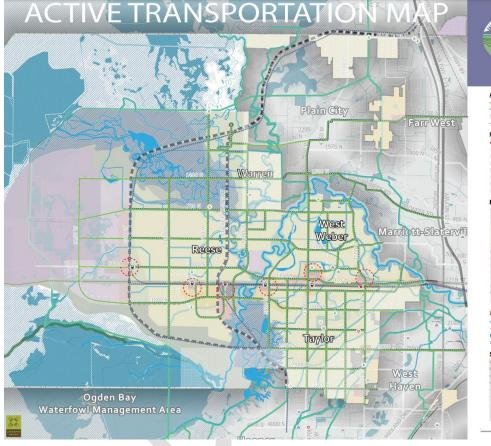
Map X: West Central Weber Proposed Streets and Transit Map



Map X: Uintah Highlands Active Transportation and Recreation Map



# Map X: Western Weber Proposed Active Transportation Map





DRAFT MARCH 2022

# Chapter 6: Parks & Recreation

[Need to include a map showing current park district boundaries]

# Vision

Western Weber desires a parks and recreation system that meets the diverse needs of existing and future generations of residents and which builds upon the unique natural setting and features such as the Weber River and the Great Salt Lake shorelines. The future parks and recreation system is envisioned to encompass a range of developed and natural parks, open space corridors and preserved natural lands that serve local, community and regional park needs. An "emerald necklace" of interconnected and unified trails, trailheads and parks is desired that will establish the Western Weber area as one of the premiere recreation locations in the region that is fully connected with other recreational, educational civic and commercial destinations in Weber County and the region beyond.

# **Existing and Projected Conditions**

# Introduction

Public parks and natural open spaces not only provide places for community members to actively recreate and improve their physical fitness. They offer residents and visitors a place to gather in celebration, to exercise in the fresh outdoor air, and experience special landscapes that provide physical and visual relief from the built environment. They can also provide a host of ecosystem conditions that can help facilitate public services such as stormwater management and flood control, improvement of air and water quality and mitigation of extreme temperature fluctuations.

### Background

According to the input received by members of the public throughout this planning process, parks, recreation, trails have consistently emerged as community priorities. As open space, parks are markers of the community's sense of place, they symbolize the openness of agricultural tradition, and they offer a promise of how the area can be enhanced in the future through the development of a distinguished and interconnected system of useable open spaces.

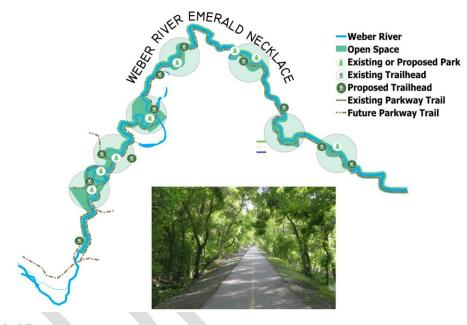
In West Central Weber, the preservation of natural open space also emerged as a clear community priority, as it is a reflection of the open land and agricultural traditions of the area. The large swaths of land in the northwestern and southwestern parts of the planning area that are currently owned by the State of Utah are of particular importance, encompassing much of the Little Weber River inlet to the Great Salt Lake and the land around Ogden Bay and the Great Salt Lake.

In the Uintah Highlands, the community desires to preserve any acreage for parks. There was a local LDS church bowery and grassy field that was used by the community as a park for years until the LDS Church sold it to a developer, with much angst from the community. There is very little undeveloped acreage left in the Uintah Highlands that could be preserved as a park, so careful park planning and grassroots community action is essential to provide for this community need.

The Reese Park, located at 7100 West and 900 South, is the only formally improved public park in the planning area. There are private parks that are owned and managed by local churches or provided for the benefit of private residential developments. In contrast, there are hundreds of acres of natural lands associated with the Great Salt Lake and Weber River, in addition to smaller swaths and corridors associated with minor drainages and sensitive lands.

# **Emerald Necklace Concept**

The emerald necklace referred to herein is a concept in which a string of community and/or regional parks are tied together with along a string of interconnected trails and pathways. In West Central Weber, the emerald necklace would run along the Weber River, using an extension of the Weber River Parkway Trail, to connect both natural open spaces and improved park area. Most of the "emeralds" on the necklace are land that are within the flood plain area and are therefore not ripe for development. Other areas along the necklace may also be identified as prime park acreage, and should also be preserved as development occurs.



# Park Types. Neighborhood Parks

Generally ranging from five to ten acres in size, a neighborhood park is sufficient for meeting the developed park needs of the surrounding neighborhoods. Neighborhood Parks typically feature sport courts and/or sport fields, perimeter walking paths, trees, open grass areas, a playground, a pavilion, picnic areas, seating areas and sometimes a restroom.

#### Community Parks.

Community Parks typically range from ten to twenty acres in size, and are large enough for meeting the needs of the greater community area. In addition to providing sports fields and sport courts, playgrounds, pavilions, walking trails, restrooms, trees, large open grassy areas, picnic areas and seating areas, they usually provide at least one specialty feature with a community-wide draw (a sports complex, recreation center or large splash park, for example).

### Regional Parks.

The largest type of park envisioned for Western Weber is the Regional Park, which primarily encompasses the natural areas associated with the Great Salt Lake shorelines, the Weber River, areas encumbered by floodplains, and other

natural features that should be preserved for the benefit of future generations. Regional Parks are greater than 20 acres in size. They will generally be much larger in Western Weber, as they will encompass large tracts of natural lands. Similar to Community Parks, Regional Parks may include specialty park features, although with a distinct regional draw. In Western Weber such facilities might include a nature center, a bike park/pump track, or an environmental education center, in addition to carefully-sited sports fields and courts, playgrounds, pavilions, restrooms, picnic areas and seating, and a wide range of multi-purpose trails and associated trailheads.

# Private Parks.

Private parks are likely to be developed as part of private development projects to help meet the needs of the residents of private subdivisions. Such parks are generally not open to the public, tend to be small, limited use playgrounds, sports courts and small pavilions. In contrast, public parks usually include significant amenities and elements expressly intended to meet public needs and demands, including sports fields and other major recreation facilities. Since private parks and recreation facilities are generally not open for public use, they are not addressed in detail in this plan.

# Western Weber Special Parks District.

The Western Weber Special Parks district was established several years ago with a mandate to provide park and recreation services for the greater Western Weber area through the targeted collection of fees and taxes. In the ensuing years the Service Area has begun to establish partnerships with Western Weber residents, communities and Weber County, with the intent of establishing strong, collaborative relationships and a tradition for sharing amenities and facilities. The primary goals of the district are to provide and maintain a range of parks and recreation sites, facilities, amenities and services with a special focus on meeting the specific needs of residents.

The district has thus far successfully acquired land for parks, although it has not been able to secure the water rights necessary for establishing and maintaining any parks. Other challenges are highlighted by the decision of Warren and West Warren to pull out of the district, reportedly due to conflicts related to funding. As a result, the district currently has no existing parks within its jurisdiction.

The Western Weber Special Parks District Master Plan is currently under development, detailing the needs and desires of the Western Weber Special Parks District. The plan is focused establishing community parks and neighborhood parks as the primary facilities for meeting the needs if the district's residents. The plan will include a range of specific ideas that are currently under development, and is intended to be unified with the goals and directives of the Western Weber General Plan, with particular emphasis on clarifying the role of the district and county, preserving existing parks and open spaces, and establishing a range of trails, paved bike/pedestrian paths and associated trailheads that provide linkages to the range of neighborhoods, destination and communities within the Western Weber area and beyond.

Range of Parks, Open Space and Trails in Western Weber



### **Existing Park Needs and Service Levels**

The Future Parks and Recreation map indicates a range of parks, primarily located along key trail corridors that form the "Emerald Necklace" system. As the area matures and more parks are established, it is recommended that detailed analyses are conducted to ensure the future parks system in Western Weber meets community needs. The first analysis that should be conducted is a Level of Service Analysis, which examines park acreage in relation to population, and the other is a Distribution/Service Area Analysis, which evaluates the distribution of parks in the planning area to determine if gaps in service exist.

# Level of Service Analysis.

The National Parks and Recreation Association (NRPA) developed the level of service analysis to help communities evaluate whether the park land amount is sufficient for meeting community's needs. The level of service analysis is a ratio calculated by dividing the total acres of park land by the population and multiplying by 1,000. This resulting figure represents the number of park acres provided for every thousand residents. This level of service analysis is generally a national benchmark tool for assessing park needs. It provides the framework for a community to compare its performance against other cities and minimum national standards.

# **Distribution Analysis.**

A distribution analysis examines how existing parks are distributed throughout the area in order to understand the spatial and locational characteristics of the area's park system. This analysis should be supported by public input to help determine the acceptable distance from home to the closest park.

### Park Land Acquisition and Development

To help meet future needs in the most cost-efficient manner, land should be secured as soon as possible to meet future park needs, which is especially critical given increasing land costs. It is recommended that no parks smaller than three acres are acquired or developed, as they are small, difficult to maintain and challenging to operate,

placing a significant burden on maintenance staff and resources. Weber County should instead focus on providing Neighborhood and Community Parks to the greatest degree possible, which will offer the most "bang for the buck" and more efficiently utilize maintenance and operations funds.

### **Open Space**

Open space, whether publicly or privately owned, provides physical and visual relief from the more developed areas. The area is fortunate to have the Great Salt Lake shorelines and a wide range of waterways, drainages, natural corridors and sensitive lands to serve as an open space system. Open space provides a host of ecological benefits. It helps purify the soil, water and air, can absorb and deflect noise, wind and visual disturbances, helps absorb carbon and reduces urban heat. These valuable lands ensure that natural drainages are available to convey stormwater and assist with stormwater infiltration into the soil. Open space is also important for protecting critical habitat and, when carefully developed with trails, can serve as connections to parks and neighborhoods.

According to public input, the preservation and incorporation of open spaces into the future community structure is important to Western Weber residents. To meet this desire, open space should be acquired and preserved as opportunities arise, providing places to extend the parks and trail system, preserve waterways, natural drainages and viewsheds, and preserve agricultural land in the community.

# **Trails and Trailheads**

Trails are an essential thread in the fabric that weaves communities together. They are an integral component of a connected community, providing direct and easy access to local parks and open space. They also offer recreation and mobility opportunities while connecting local homes and businesses, essential services, and regional transit systems. There is strong public support for the development of additional trails in West Central Weber.

The Map X and Map Y illustrates the proposed future trails for the planning area. Rather than defining exact alignments, the concept establishes the general corridors where regional trail connections are necessary or desired. Most waterways, both manmade and natural, are proposed to serve as a trail corridor. The resulting regional trail framework creates a fully-interconnected system for the area, serving the east, west, north and south portions of the area, and connecting the Great Salt Lake to the area and providing regional trail connections to the north, east and south. Although not illustrated, local trails are encouraged to connect the regional trail system to local parks, open spaces, schools, neighborhoods and destinations. These routes will provide a finer grain of recreation and travel options.

### Trailheads.

The future park system should be linked together through an interconnected system of trails and trailheads. Utilizing parks as trailheads will increase the efficiency of such investments, since restrooms and other amenities can meet both user groups' needs. Map X and Map Y show the general location of trailheads. The county should work with the parks district to establish a reasonable distance along the trails system between major trailheads, then select which proposed trailheads on the map will be major trailheads. A major trailhead has public restrooms and culinary water facilities. The remaining trailheads shown between the major trailheads are intended to be minor trailheads. Minor trailheads only provide a handful of parking spaces, informational trail and wayfinding signage, and access to a trail. The intent of establishing so many minor trailheads is to provide many points along the trails network to access the trails, and provide a greater distribution of trail accesses throughout the community to provide for optimal community connectivity.

Trail and trailhead design standards should be established as part of the ongoing Western Weber Special Park District Master Plan. Recognition should be given that the implementation of the entire trail planned network may take generations to realize.

# **Other Trail Improvements.**

In addition to providing a complete and interconnected network of trails and trailheads, residents also indicated a desire for safe trail crossings at major roadways and improved trailhead facilities. The establishment of a consistent regulatory, wayfinding and interpretive sign system is an important component of the county's trails system. It can inform trail users of use regulations, location of key destinations, and provide awareness of proper public stewardship of the trail and open space system.

Figure X: Example of trail wayfinding sign family (from Ogden Valley Wayfinding Plan):



The Western Weber trail system should be implemented as opportunities arise, by securing property for trails, trail easements and trailheads, and by negotiating trails as part of development approvals. The future trail system should focus on segments that expand the existing trail network, fill gaps or otherwise help achieve the long-term vision. Extension of the Weber River Trail through the area to the Great Salt Lake should be a major goal of this chapter.

Completing the long-term regional trail corridors through Western Weber should be one of the top priorities, facilitating regional access and linkages to amenities and destinations as part of establishing specific alignments and priorities for implementation. Trail and trailhead enhancements and system-wide wayfinding and signage are also key for improving the usability of the Western Weber trail system.

## Trails Foundation of Northern Utah (TNFU).

The Trails Foundation of Northern Utah maintains cooperative relationships with a range of agencies and stakeholders in an effort to provide trails as part of the best possible use of natural lands and resources. Their process for acquiring trails on private land should be cooperative and capitalize on unforeseen opportunities, utilizing easements and land swaps as key implementation tools. Existing trails in the area are highlighted by Pioneer Trail and a range of smaller trials in Hooper, which are heavily used. Key future trails include those planned for West Haven at 4300 West, and a trail east of 4700 West and north of 4000 South. A new trailhead has been established near Smith & Edwards, providing access to the 4000 North Rail Trail. The trail is envisioned to be extended in the future. TNFU strongly supports connecting the Centennial Trail along the Ogden River to West Central Weber.

# **Goals, Principles & Implementation Actions**

Parks and Recreation Goal 1: Provide for the physical, mental, and emotional needs of the community by creating physical park locations in which existing and future residents may recreate, exercise, blow off steam, play, quietly contemplate, and connect with and enjoy nature.

**Parks and Recreation Principle 1.1:** In tandem with Land Use Goal 7, Support the creation of a regional, community, and neighborhood parks and trails system along the Weber River.

**Parks and Recreation Action Item 1.1.1:** Create an "Emerald Necklace" regional park system along the Weber River that includes a linear park system along the river and both natural and improved parks, or "emeralds," along the linear park system.

**Parks and Recreation Action Item 1.1.2:** Create Weber River Corridor Park that includes all land within 300 feet of the high-water mark of the Weber River. Exact this land from the landowner at the time of development where appropriate. Reserve an easement for the future park when exaction of the land is not appropriate. Establish a Weber River corridor setback where no permanent structures can be constructed within 300 feet of the high-water mark of the river.

**Parks and Recreation Action Item 1.1.3:** In cooperation with the Park District, pursue opportunities to acquire park land along the Weber River. The areas shown on the Future Land Use Map present some opportunities, but pursue other opportunities with landowners as development along the river occurs.

Parks and Recreation Action Item 1.1.4: Encourage areas in the floodplain to be held as public park land. Pursue opportunities to create nature parks in floodplains, unless a more formal park is more desirable in that area.

Parks and Recreation Principle 1.2: Support the creation of parks and recreation districts to own, operate, and maintain parks, trails, and recreational facilities.

Parks and Recreation Action Item 1.2.1: Encourage the formation of a parks district in the Uintah Highlands area.

Parks and Recreation Action Item 1.2.1: Encourage the expansion of the West Weber Parks Special District to include all of West Central Weber.

**Parks and Recreation Principle 1.3:** In tandem with Land Use Principle 2.5, support smart-growth principles by ensuring new development contributes a fair share to providing both neighborhood and community parks.

**Parks and Recreation Action Item 1.3.1:** Work with the parks district to analyze the desired ratio of neighborhood park acreage per 1000 residents. Using this ratio, determine how many neighborhood park acreas should be provided per residential unit. Evaluate acreage needs for both improved and natural park acreage. Revise development regulations to ensure new development provides their proportionate share of neighborhood park acreage.

**Parks and Recreation Action Item 1.3.2:** As development occurs, neighborhood park improvements should be completed at the expense of the developer. Development of, or contribution toward the development of, a neighborhood park should be considered a "project improvement," under the impact fee act. The cost for improvements thereof should not be in lieu of impact fees charged for park "system improvements," if applicable. Pressurized secondary water should be provided by the developer for each neighborhood park. Support the local park district's role in acquiring, owning, and operating these parks.

**Parks and Recreation Action Item 1.3.3:** For smaller developments in which no meaningful neighborhood park space can be provided, consider a fee in lieu of park acreage contribution.

**Parks and Recreation Action Item 1.3.4:** Encourage the local park district to create an impact fee for "system improvements." Generally, "system improvements" will be improvements to larger community or regional parks.

**Parks and Recreation Principle 1.4:** Provide for open space areas within residential areas as a means of breaking up development and to provide recreational opportunities and enhance visual aesthetics of a neighborhood.

**Parks and Recreation Action Item 1.4.2:** Amend the County's Master Planning Development Overlay Zone and other development tools to incentivize the creation of public parks above and beyond that suggested in **Parks and Recreation Action Item 1.3.1.** 

**Parks and Recreation Action Item 1.4.5:** Open space that is preserved in a residential area should first and foremost be offered to the local parks district as an improved park. If the parks district does not desire the park, a HOA-owned and operated park that is open to the public should be provided.

**Parks and Recreation Action Item 1.5.2:** As development occurs pursue opportunities to locate public parks adjacent to new schools, with strong pedestrian connectivity between the two. Pursue opportunities for joint management and maintenance agreements for school/park shared facilities.

**Parks and Recreation Action Item 1.4.7:** Where a park is not desirable, low-impact crop production, such as a small hobby farm or community garden, should be encouraged and supported. The low impact raising and grazing of animals should also be supported as long as sufficient acreage and land vegetation exists that ensures overgrazing is unlikely.

Parks and Recreation Principle 1.5: Provide regional parks that support large-acreage parks and recreation. These parks may be natural parks in areas where natural land preservation is valuable, but may also include one or more large County or District park complex with sports fields, recreation centers, tracks, etc.

Parks and Recreation Action Item 1.5.1: Pursue opportunities to preserve the large regional park area shown on the Parks and Recreation Map.

Parks and Recreation Goal 3: Ensure that residents of Western Weber have equitable access to parks

**Parks and Recreation Principle 3.1**: Future levels of service for parks will be established concurrently with the growth and development of the parks and recreation system.

**Parks and Recreation Action Item 3.1.1:** Develop and implement a signage and wayfinding system for recreational and active transportation trails. Provide ample information about available facilities, amenities and regulations.

Parks and Recreation Action Item 3.1.2: Acquire park land to meet LOS and distribution needs as soon as possible to avoid escalating land costs.

Parks and Recreation Principle 3.2: Ensure that new parks and open space provide high-quality recreation opportunities for the community

Parks and Recreation Action Item 3.2.1: The acquisition of neighborhood parks should include three or more acres, whenever possible.

**Parks and Recreation Action Item 3.2.2**: Develop each park with a combination of unique design, themes and amenities to encourage strong identities for each park in the context of the surrounding neighborhood or community. Match the design theme with the themes fleshed out during small area planning, as provided in **Community Character XYZ**.

Parks and Recreation Action Item 3.2.3: Incorporate public art through artistic dark-sky lighting, furnishings, plantings, sculpture, landscape art and other methods of artistic expression into parks and other improved public landscapes.

Parks and Recreation Action Item 3.2.4: Encourage the park district(s) to adopt minimum park amenities standards, and ensure development of parks meet or exceed the established standards.

Parks and Recreation Principle 3.3: Ensure that new development provides adequate open space, buffering and landscaped areas

**Parks and Recreation Action Item 3.3.1:** Modify codes and ordinances to establish developer participation in the provision of small private parks, open space, and trails.

Parks and Recreation Goal 4: Maintain a high standard of maintenance for the area's parks.

**Parks and Recreation Principle 4.1:** Continue to improve the best management and maintenance procedures to protect the parks and recreation investments in the planning area.

**Parks and Recreation Action Item 4.1.1:** Protect the community's investment in future sports fields by resting fields regularly to prevent damage by overuse.

**Parks and Recreation Action Item 4.1.2:** Encourage local park districts to update annual revenue collection and budgets to ensure funding for operation and maintenance of parks and other recreation and open space lands is sufficient to meet needs.

**Parks and Recreation Action Item 4.1.5:** Work with parks districts to update parks in a way that helps reduce maintenance requirements while promoting better long-term use of public parks and recreation amenities.

Parks and Recreation Action Item 4.1.6: Work with park districts to increase the variety of amenities in parks to promote park resiliency.

**Parks and Recreation Action Item 4.1.7:** Support the park district's role in providing amenities and facilities to help residents "self-maintain" their parks and park facilities (trash receptacles, animal waste containers, hose bibs, pet clean-up stations, etc.).

Parks and Recreation Action Item 4.1.8: Protect the urban forest and naturally and non-naturally occurring vegetation in the area's parks and open spaces.

Parks and Recreation Goal 5: Promote water conservation and similar practices to help ensure the area's parks and trails are sustainable and resilient.

**Parks and Recreation Principle 5.1:** As new parks, open space, recreation facilities and trails are developed, utilize the most up-to-date technologies to conserve water and other resources in public parks and associated facilities.

**Parks and Recreation Action Item 5.1.1:** Utilize drip irrigation, moisture sensors, central control systems, appropriate plant materials, soil amendments and other county requirements as applicable to create a more sustainable Western Weber parks and recreation system.

**Parks and Recreation Action Item 5.1.2:** Implement industry standards and best practices to ensure plants are water-wise, regionally appropriate and as low maintenance where appropriate to reduce maintenance and water demands.

Parks and Recreation Action Item 5.1.3: Convert non-active areas of parks and other public lands to water-wise plantings and mulches, using native plants where possible, to reduce water and maintenance demand.

Parks and Recreation Goal 2: Provide additional support for Parks and Recreation Goal 1 by providing recreational trails and pathways that interconnect neighborhoods and provide off-street access to parks, schools, and other community destinations.

Parks and Recreation Principle 2.1: Trail and pathway infrastructure should grow at a commensurate rate to population growth.

Parks and Recreation Action Item 2.1.1: In tandem with Active Transportation Principle XXX, as primary roads are improved, a parallel separated bicycle and pedestrian trails should be installed.

Parks and Recreation Action Item 2.1.2: Provide safe paths for children going to and from schools and parks.

Parks and Recreation Action Item 2.1.3: Seek opportunities to install multi-use paved trails along permanent features in the area such as railroads, manmade and natural water courses, and street. Ensure developers install these pathways as development occurs.

**Parks and Recreation Action Item 2.1.4:** Collaborate with the Trails Foundation of Northern Utah, the Utah Department of Transportation, property owners, local transportation agencies, adjacent cities, canal and railroad rights-of-way owners, and others affected to identify the best alignments for trails shown on the Parks and Recreation Map.

**Parks and Recreation Action Item 2.1.5:** In open space areas that are intended to remain natural open space, such as regional parks, consider other trail types that are not asphalted, such as equestrian trials and hiking trails.

Parks and Recreation Action Item 2.1.6: Pursue additional funding options for the installation and/or connection of trails.

Parks and Recreation Action Item 2.1.7: Implement the following trails and pathways cross sections, or similar:

[Insert cross section for paved pathway, equestrian pathway, and hiking trail.]

Parks and Recreation Goal 7: Complete a comprehensive, interconnected recreational trail network over the next 20 years.

Parks and Recreation Principle 7.1: Assure that the Western Weber Trails System Meets Public Needs and Expectations

Parks and Recreation Action Item 7.1.1: Continue to support the Trails Foundation of North Utah in making trail and bike lane maps available to the public online and in the form of printed maps.

**Parks and Recreation Action Item 7.1.2:** Develop an accessible network of supportive pedestrian infrastructure, including sidewalks, curb ramps and trails near existing and future parks, trailheads, transit stops, and other high-use community destinations.

**Parks and Recreation Principle 7.2:** Require land use planning and the development review processes in Western Weber to incorporate trail master planning that prioritizes public access to trails.

**Parks and Recreation Action Item 7.2.1:** Continually evaluate system-wide trail needs as part of future planning efforts, focusing on closing gaps and improving connections with existing and future neighborhoods, destinations, parks, recreation facilities and future transit stations.

**Parks and Recreation Action Item 7.2.2:** Require private development projects to finance and install bicycle facilities, sidewalks and trails recommended in this and the transportation chapter, along with their corresponding active transportation and recreation maps.

**Parks and Recreation Action Item 7.2.3:** Require sidewalks, pathways, plazas, or other pedestrianfriendly entrances to all buildings in village areas or along where commercial or multifamily housing uses occur.

Parks and Recreation Principle 7.3: Maintain trails as safe, attractive and comfortable amenities for the community.

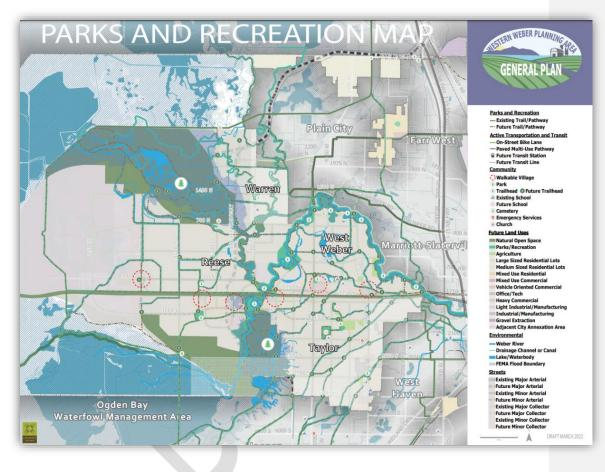
Parks and Recreation Action Item 7.3.1: Ensure that maintenance routines include the control of weeds (particularly thorny species), removing trash and debris and selective plowing of crucial routes to facilitate winter trail use.

**Parks and Recreation Action Item 7.3.2:** Promote an "Adopt a Trail" program to encourage trail user assistance in maintaining the trail system. Encourage participants to become involved in all aspects of trail development through maintenance and long-term improvements.

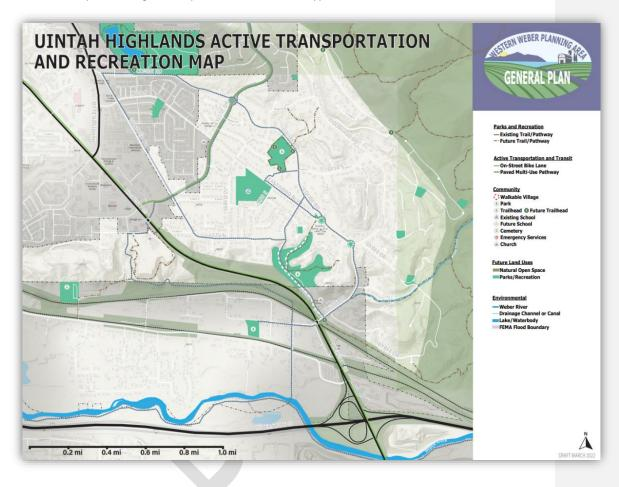
**Parks and Recreation Action Item 7.3.3:** As trails are installed, consider installing a safe system of dark-sky compliant trail lighting and emergency response stations along major/popular routes where appropriate.

Maps

Map X: Western Weber Proposed Parks and Recreation Map:



Map X: Uintah Highlands Proposed Parks and Recreation Opportunities:



# **Chapter 7: Utilities & Services**

# Vision

Western Weber County desires adequate utilities and public services that provide for the current and long-term needs of the community. Weber County, other utility and services providers will provide infrastructure and services to support local roads and streets, paths and trails, and schools and parks.

# **Existing and Projected Conditions**

The capacity and quality of utilities and public services significantly affect the rural quality of life enjoyed by those who live and own property in Western Weber County. Residents expressed concern that population growth will increase the demand for utilities and public facilities and services. As the population increases, it is important to ensure that supply of services keeps pace with demand and that the expansion of utility infrastructure is planned to accommodate future needs.

The community consensus is that utility infrastructure development should be available when it is needed but should not drive growth, and that planning for future utility services should observe the limitations of the water and soil resources of the area.

The goals and principles presented in this element are designed to support planning for adequate utility and public services, either during the land development process or through appropriate government programs.

It is important that new development pay its fair share of the cost of expansion of utility infrastructure and provision of services to newly developed areas of the planning area. Most utilities and public services require a substantial investment that must be planned well in advance of the need for the services. Major factors in determining the amount, location and type of growth that Western Weber County can anticipate include who will pay for improvements and where those facilities will be located.

Residents in the unincorporated areas of Western Weber rely on individual water and sewer systems and on private companies and special-use districts to develop, operate, and maintain most of the community's water, sewer, and electric power utility services.

Planning, zoning, and general administrative services are provided directly by Weber County. Fire and emergency response services are provided by Weber Fire District, while police service is provided by the Weber County Sheriff's Office. Weber School District serves the residents of Western Weber Planning Area.

# Water Use and Preservation

As of the 2022 State of Utah Legislative Session, general plans are now required to estimate water demand based on land use categories. While this requirement is not required to be fulfilled until 2026, this plan address it based on best available information at the time. This requirement should be revisited as better information becomes available.

The amount of water needed to sustain certain land uses are provided in the following table. The land use categories are based on the categories found in the State's water plan. This data is based on information provided by the Taylor West Weber Water District. The district reports 2,684 residential customers. At approximately three people per household, this assumes the population they serve is approximately 8,052 people. The gallons per capita per day (GPCD) water demand in the last column ties the water use to the population. This provides an industry-standard metric that helps establish the amount of water necessary to sustain the current population. It also can help project water demand as the population changes.

# Table X: Taylor West Weber Water District – Culinary Water Use

Land Use Category	Connections	Gallons Per Day	Gallons per Unit per Day	Gallons Per Capita Per Day (GPCD) Water Demand
Residential	2684	752,580.65	280.40	93.47
Commercial	23	11,483.87	499.30	1.43
Institutional	8	14,000	1,750	1.74
Industrial	No Data	No Data	No Data	No Data
Agriculture	39	48,322.58	1,239.04	6.00
Mining	No Data	No Data	No Data	No Data
Aquaculture	No Data	No Data	No Data	No Data
Power Generation	No Data	No Data	No Data	No Data

Source: Taylor West Weber Water District, billing dates May 1, 2022 through May 31, 2022.

# Table X: State of Utah Agricultural Water Duty (4.0 Acre-Feet per Acre per Year)

	Aaraa		Gallons per Acre	Gallons Per Capita Per Day* (GPCD) Water
Land Use Category	Acres	Gallons Per Day*	per Day*	Demand
Agricultural	27,169	97,019,680	3,570.97	12,049.14

Source: Utah State University Extension<sup>15</sup> based on 2019 data.

\*Gallons per day averaged for each day in a year and based on the area's 4.0 acre-feet per acre annual irrigation duty.

<sup>&</sup>lt;sup>15</sup> [Citation needed] Pulled July 5, 2022 from

https://digitalcommons.usu.edu/cgi/viewcontent.cgi?article=3107&context=extension\_curall#:~:text=The%20county%20had%2028%2C259%20acres,cropland%20and%20pastureland%20were%20irrigated.&text=The%20growing %20season%20in%20Weber,four%20and%20a%20half%20months.

## The effect of patterns of development on water demand and water infrastructure

Based on existing trends in agricultural water being exchanged for municipal and industrial water, the State Division of Water Resources estimates that by 2065 there will be somewhere between 15,700 acre-feet and 26,100 acre-feet of water converted from agricultural water into municipal and industrial water.

Potential Conversion from Agricultural to Municipal and Industrial (M&I) Use Between 2020 and 2065 <sup>16</sup>				
Low Range	Mid Range	High Range		
15,700 acre-feet	20,900 acre-feet	26,100 acre-feet		

#### Methods of reducing water demand and consumption

The Utah Division of Water Resources has set a goal to reduce the Weber River basin's per capita water consumption by 20 percent by 2030. They further desire to reduce it by 30 percent by the year 2065.

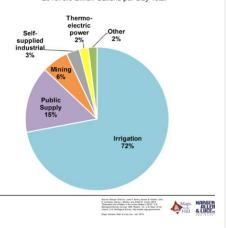
Integrated throughout this Water Use and Preservation section, methods of reducing water demand and consumption are addressed pursuant to [cite state code reference].<sup>17</sup>

## **Culinary Water**

Weber County currently plays no direct role in supplying culinary water to the planning area. Whether through development of additional private sources or expansion of existing community water systems, the area's projected growth will require additional culinary water and new water infrastructure.

West Central Weber residents expressed great concern over the availability and quality of culinary water sources. A number of the residents and businesses in West Central Weber rely on private water wells and developed springs for culinary (drinking) water service, but many residents depend on water service from three individual water companies. Taylor-West Weber Water Improvement District, Warren West Warren Water District, and Bona Vista Water Improvement District are the primary water service providers in the planning area. Each water company has a limit on the number of customers it can serve, based on its public water system certification. Apart from authorized capacity, water service providers are limited by the production capacity of their water





sources, primarily wells, and several have experienced deliverability problems in the past, despite having fewer customers than their authorized capacity. Weber Basin Water Conservancy District is the water wholesaler for Weber County and has several projects underway to help expand service capabilities to water companies in the western portion of the county. Long term solutions from Weber Basin include surface water treatment.

Surface water can be treated for culinary uses, but the construction and operation of water treatment facilities are expensive. As the area's available water resources become scarce over time the State's plan is to tap water resources from other drainage basins. The Bear River Development Act of 1991, the infrastructure of which at the time was

<sup>&</sup>lt;sup>16</sup> Water Resources Plan (2022) pg 78. Pulled June 2, 2022 from https://water.utah.gov/wp-

content/uploads/2022/01/Water-Resources-Plan-Single-Page-Layout.pdf.

<sup>&</sup>lt;sup>17</sup> Cite state code reference

projected to be needed to serve the planning area by 2015, is a planned surface water development source for the area. Given technological advancements, conservation efforts, and other water projects in the area, the need for this infrastructure is now projected to be another 30 years out. The project will bring approximately 50,000 acrefeet of new water availability to the Weber Basin Water Conservancy District.

## Culinary Water Reduction Opportunities

Reducing culinary water waste is more challenging and perhaps more invasive than addressing water waste in secondary and irrigation water systems. This is because it effects the use of water inside buildings. Below are some methods that can be or are being employed to address this concern:

- The state has recently enacted new rules further restricting the amount of water allowed to flow from sink faucets and showers.<sup>18</sup>
- Require water-wise educational signage in all public restrooms and hotel bathrooms that remind the
  public to be water conscientious and that encourage use of water only for what is necessary.
- Conduct robust educational campaigns to continually remind the public how to best conserve water.
- Provide outreach to schools to teach and encourage students to use water-wise behavior.
- Fund grants or loans for home plumbing repair of leaky or aging water infrastructure.

## **Secondary Water**

For the purposes of this general plan, "secondary water" refers to untreated pressurized water intended for the watering of outdoor landscaping.

Parts of the planning area are served by secondary water. Hooper Irrigation Company provides most of the secondary water service in West Central Weber. This water service is pressurized in the area south of the 12 Street corridor and east of the Weber River. The company is working toward providing pressurized services on the north side of the 12 Street corridor and east of the Weber River.

Neither the Taylor West Weber nor the Warren West Warren culinary water districts allow the use of culinary water for secondary water purposes. The districts do not have the capacity to serve secondary use. Both districts require provision of secondary water service prior to their approval of their culinary water use. Developers in areas that are not served by Hooper Irrigation Company have historically proposed individual secondary water systems per subdivision. These systems have not had long term success, and both water districts are leery about approving more culinary service unless the area is served by a well-established secondary water company.

Because both districts condition access to their culinary water on a secondary system over which they have no control or authority, it may be more prudent for these districts to control and operate both culinary and secondary water services, or plan for the unintended probability that their culinary service might be used for secondary purposes.

## Secondary Water Reduction Opportunities

Weber Basin Water Conservancy District estimates that the typical yard of a single-family residence within its service area provides 8,000 square feet of turf grass or similar water intensive ground cover. This amount of turf grass and similar water-intensive ground cover requires approximately 10 percent more water than a typical single-family residence. In West Central Weber, the minimum lot area is predominantly 40,000 square feet. Assuming the lot owner covers 20,000 to 30,000 square feet of the lot in turf grass, the yard will demand between 50 and 64 percent more water than the typical indoor residential use.

Replacement of existing turf grass with water-wise landscaping and irrigation practices can significantly reduce this water demand. For example, drought tolerant plant species that are watered with targeted low-water irrigation,

<sup>&</sup>lt;sup>18</sup> [insert state code citation]

such as drip or trickle irrigation, and that are surrounded with rock, wood, or similar mulch can significantly reduce outdoor watering demands while continuing to provide an aesthetically pleasing landscape. There is a 40 to 90 percent water savings when switching from pressurized sprinkle irrigation to low-pressure drip or trickle irrigation.<sup>19</sup>

One of the best methods to reduce water use is to tie a financial value to the excessive use. To do this, metering is necessary. State code was recently changed to require all secondary water connections to be metered by 2030. Pricing water based on quantity used has proven useful for culinary systems.

Reducing lot area requirements and setback requirements will reduce ground area to be covered, and therefore will also help reduce an owner's desire for the more water-intensive ground cover.

Several water providers, with funding from the state, have started a turf buy-back program to provide financial assistance to turf replacement. Turf amortization through regulation or buy-back should be promoted. The County should also amend its street right-of-way standards to require water-wise landscaping within the public right-of-way.

The goals, principles, and implementation actions section of this chapter include additional water conservation recommendations.

# **Irrigation Water**

For the purposes of this general plan, "irrigation water" refers to gravity fed untreated water usually used for flood irrigation.

There are a number of private irrigation companies that serve West Central Weber. These systems are comprised of gravity-fed canals and ditches. A gravity fed system requires a certain volume of water directed into it, called headwater, in order to maintain its ability to push adequate water flows to the furthest extent of the ditch system. Because of this, irrigation companies have a limited supply of water rights or shares that can be transferred to other systems or converted to other water uses. As development occurs and demand increases for secondary pressurized water, it would be beneficial to be able to transfer irrigation water into a pressurized system. If irrigation systems are also pressurized in order for irrigation water to continue to provide necessary delivery flows then there may be more motivation to allow the transfer or conversion of water rights to other systems. For this reason, Weber County should find ways to motivate and encourage the pressurization of irrigation systems.

## Irrigation Water Reduction Opportunities

Typical flood irrigation wastes approximately 50 percent of the water applied through evaporation or percolation. Water wasted through percolation is water that seeps into the earth without positively moistening the root system of the crop. Similarly, typical spray irrigation wastes approximately 35 percent of the water applied.

Drip or trickle irrigation. In many agricultural circumstances, low-pressure drip or trickle irrigation can lead to increased crop production while increasing the efficiency of water use. It can more efficiently target a plant's roots, thereby avoiding much of the waste resulting from flood and spray irrigation. It can also be used to provide a more targeted method of fertilizer delivery.

However, while more water-efficient, in certain circumstances drip or trickle irrigation has limitations that may offset the overall balance of sustainable agriculture. The lifespan of drip and trickle irrigation tubing and emitters is relatively short and requires regular replacement, sometimes annually. Hard water clogs tubing and emitters and

<sup>&</sup>lt;sup>19</sup> Natural Resources Conservation Service (NRCS), *National Engineering Handbook, Irrigation Guide*. (1997). Pulled on June 21, 2022 from https://www.nrcs.usda.gov/Internet/FSE\_DOCUMENTS/nrcs144p2\_033068.pdf.

requires regular cleaning or replacement of emitters, or installation of a water softening system. An agricultural operator must weigh the water efficiency benefits with the overall agricultural productivity.

Ditches and canals. As with flood irrigation of crops, a significant amount of water is wasted in evaporation and percolation in flood irrigation delivery systems. This water waste is eliminated in a sealed system. As new development occurs, the construction and burial of a sealed irrigation water delivery system in place of existing ditches and canals will move each irrigation system towards a more water-efficient future.

## Water Reduction in County Operations

State statute requires a County's general plan to consider opportunities for the county's operations to eliminate water waste. Weber County's water-intensive operations are fairly minimal compared to the operations of incorporated cities, but there are facilities that could contribute to water reduction, even if only minimally.

Weber County is responsible for the operations of the Weber Center, the Sheriff's Complex, Ogden Eccles Conference Center, Perry Egyptian Theater, Weber County Sports Complex, the Golden Spike Events Center, and Fort Buenaventura, Memorial Park, and North Fork Park. In each of these facilities, the county should consider the water-saving improvements listed in the goals, principles, and implementation action section of this chapter.

## Wastewater

Utah state law requires that community sewer service be provided by a "body politic," either a service district created by the County Commission or the Commission itself. The Commission may create a special district and delegate sewage control to the board of that district, while maintaining some control when it comes to the boundaries of the district. For community sewer systems that are not governed by a district, the County remains the body politic.

Sewer service for a limited portion of the planning area is provided by four districts: Central Weber Sewer Improvement District, Little Mountain Service Area, and Uintah Highlands Improvement District. Residents outside of existing sewer service areas rely on individual septic drainfield systems.<sup>20</sup>

## **Existing Services**

The body politic for each of the three sewer districts in the planning area is the district's governing board and not the County Commission, although current commissioners have a seat on the board of the Central Weber Sewer District and Little Mountain Sewer District.

## Central Weber Sewer Improvement District

The Central Weber Sewer Improvement District provides wholesale wastewater collection and treatment in the Taylor and West Weber areas. As a wholesale provider, Central Weber provides main sewer trunk lines through the area, but does not provide, own, or operate any of the smaller community lines that serve the area. In the absence of another entity owning and operating these community lines, the responsibility has defaulted to Weber County.

Weber County has a sewer master plan, as depicted on Map X. The plan provides a number of service areas wherein wastewater will gravity flow to the area's planned centralized lift station. The lift station will pressurize the wastewater and send it either to another lift station, or to one of Central Weber's main gravity trunk lines.

<sup>&</sup>lt;sup>20</sup> To use a septic system, a building lot must be at least 20,000 contiguous square feet of less than 25% slope if the culinary water supply is from a community water system, or 1 to 1.75 acres of land if culinary water service is from an individual well. There must also be room on the parcel for a wellhead protection zone if a well exists, and a replacement drainfield in case the initial drainfield fails.

# [insert sewer master plan map here.]

As development in the area occurs, the sewer master plan will need to be expanded to address more service areas and lift stations that feed into Central Weber's gravity lines. The County's desire is to move the entire West Central Weber area's wastewater to Central Weber's treatment facility in Marriott-Slaterville.

## Little Mountain Service Area

The Little Mountain Service Area provides sewer service to a few owners in the extreme western part of West Central Weber. It currently has capacity to serve more land in the immediate area, but does not have significant capacity like Central Weber. Little Mountain provides both wholesale and retail sewer service, and as such owns all of the lines connected to it. Recently, Little Mountain Service Area has provided a will serve letter and commitment to expand its service boundaries to a new development proposed along 7500 West.

### Uintah Highlands Improvement District

The Uintah Highlands Improvement District serves both culinary water and sanitary sewer to the Uintah Highlands area. Like Little Mountain, Uintah Highlands provides both wholesale and retail sewer service, and as such owns all of the lines connected to it. The Uintah Highlands service area is nearly built-out.

# Future of West Central Weber Sewer

The county plans for the entire planning area to be provided with sewer services at some point in the future. The County will likely need a special improvement district with revenue generation capability to own and operate existing and new service lines and lift stations in West Central Weber. When wastewater collection lines that connect to Central Weber Sewer Improvement District reach the same area served by Little Mountain, the County should encourage the two systems to merge into one consolidated sewer service.

Where sewer service is not available, most develop using septic systems. The Weber Morgan Health Department reports concerns over septic system densities in West Central Weber. New septic systems should be avoided.

One critical missing component of wastewater collection is the possible reuse of the reclaimed water. Weber County should work with the state and local secondary water service providers to use reclaimed water for secondary water purposes.

## Surface and Stormwater

The installation and maintenance of surface and stormwater management infrastructure is generally the responsibility of the developers and homeowners of development projects in Western Weber. As with sewer and water service, there currently is no county-wide entity for the planning and operations of surface/stormwater management facilities.

# [insert water courses map here]

The county completed a stormwater master plan in [date]. The plan covers only West Central Weber. In 2020 the County funded a stormwater utility account. In 2021 the County applied a small stormwater tax to help fill the stormwater utility account to fund significant stormwater management improvements.

There is a public desire to entertain cross-jurisdictional stormwater infrastructure facilities planning. West Central Weber is downhill from most of the surrounding jurisdictions. Each uphill jurisdiction drains into West Central Weber. This leaves the owners in West Central Weber responsible for the management of this drainage. It would be beneficial to the future residents and businesses in West Central Weber to study and coordinate drainage systems as they cross from the Wasatch Mountains to the Great Salt Lake.

When doing cross-jurisdictional coordination, it may prove beneficial to create a special stormwater district similar to that in Salt Lake County. This new district would help consolidate services, and be the revenue generation and operations and maintenance entity for the entire county.

**Commented [E5]:** Insert map emphasizing water courses.

# Electric Power, Natural Gas, and Utility Corridors

## Electricity

Weber County neither owns nor operates power generating facilities, nor does the county distribute electric power. Rocky Mountain Power provides this service in Western Weber County. Rocky Mountain Power owns and operates high-voltage transmission lines in the center of the county, and new power distribution lines will be extended in the future to support new growth.

Members of the public have expressed their desire to see overhead utility lines placed underground. Undergrounding utilities will help create more attractive communities, and provide safer and more resilient power infrastructure.

There has been increasing interest in solar energy development in West Central Weber. The Wasatch Front has a uniquely high solar index. This makes photovoltaic (solar panels) solar power generation more proficient than if conducted in other areas of the country. Weber County recently adopted a solar energy overlay zone that, out of an abundance of caution given the new use and unknown effects of it, may be more stringent than it needs to be in the future. Weber County should consider new policy that champions photovoltaic power generation.

## **Natural Gas**

The planning area is served by natural gas from Dominion Energy. Reducing dependence and resulting pollution from natural gas service was a subject of proposed legislation in the 2022 legislative session. Decreasing dependence on natural gas by replacing it with electric-powered heating and cooking appliances can lead to reduced emissions in the area. This can lead to reduced pollution during local inversions. This may be an idea worth pursuing in the future.

Along this same vein, smart growth principle 3.x.x is aimed at reducing emissions by increasing building efficiency standards.

# **Utility Corridors**

To date it does not appear that large scale utility corridor planning has occurred. Designating large scale utility corridors may be beneficial to residents of the area, the county at-large, and utility owners, by designating alignments for utilities, pipelines, and other large scale cross-county utility projects. The County should create these corridors and require the colocation of utilities within these corridors.

# **Public Safety**

The Weber Fire District provides fire and ambulance services to the planning area, as well as other incorporated areas in the vicinity. Weber Fire District Station 66, located in Taylor, provides fire and emergency response services. Response to major incidents is supplemented through automatic and mutual-aid agreements which Weber Fire District maintains with other fire agencies.

The Weber County Sheriff has a precinct office on 712 12th Street in Ogden which provides public-safety patrol in Western Weber. The public has expressed a general satisfaction with the level of policing service provided to the area. As the population grows, policing levels of service will need to grow proportionately.

The public has expressed some concern regarding the relationship between increased housing densities and crime. There is evidence that suggests that as density increases so does the demand for police response. Generally, this due to increased population density in the area, and not due to increase crime rate per capita. In areas that are well kept and economically successful there is no evidence to suggest that the per capita police response is disproportionately greater due to higher densities.

# **Public Schools**

Weber School District serves the educational needs of Western Weber County. West Weber Elementary School, located in Western Weber, serves younger grades while older students attend Walquist Junior High in Farr West and

Freemont High School in Plain City. Three new schools are planned in the area, an elementary, junior high and high school. The new high school is currently under construction at approximately 4400 West 2200 South in Taylor. It is scheduled to open in 2023.

The school district is allowed by state law to plan, provide services, and operate with a fair degree of autonomy from county regulations. However, school sites are still required to obtain a land use permit from the county and show compliance with general site standards. The amount of land that schools consume appear to be increasing over time. The parcel on which the new high school, named Westfield High, is locating contains approximately 52 acres. By way

of comparison, Ogden High School occupies 21 acres, Ben Lomond High School occupies 33 acres, and the Ogden Weber Applied Technology College currently occupies approximately 45 acres (the college owns surrounding vacant land for possible future expansion to about 100 acres).

High School Name	Class	No. of Students	Year Built	Land Acreage
West Field (Taylor)	TBD	1500 (Estimate)	2023	52.00
Fremont	5A	2109	1994	51.32
Weber	6A	2078	1973	47.67
Roy	6A	1812	1965	38.52
Bonneville	4A	1400	1960	29.01
Ben Lomond	3A	1208	1953	33.03
Ogden	3A	1250	1937	21.51

The Weber School District's increasing demand for acreage poses a community planning challenge. The placement and configuration of Westfield High blocked several critical pedestrian-scale neighborhood pedestrian and street

connections. Had the school district and the County collaborated on site design for outcomes that provide for both the neighborhoods and the school district it would have resulted in an optimal community benefit and would have likely resulted in less infrastructure cost for both the school district and the county.

If the district's trend of increasing land acreage per school site remains consistent, the County should plan accordingly. It would be beneficial to the community for larger school campuses to be divided by a pedestrian pathway, or, when blocklength merits it, a public street. There are several high school campuses along the Wasatch Front that are divided by a public street.



## **Uintah Highlands**

Utilities and services needs of the Uintah Highlands area are quite different than West Central Weber. Being nearly built-out, utility and services demands are not likely to significantly increase.

Residents in the area desire better secondary water service, citing concerns over low pressure. They also are concerned that the area has limited access to high speed internet. The county should look for opportunities to help those applicable service entities improve services.

Another service need in the Uintah Highlands is the completion of stormwater infrastructure, including the construction of curb and gutter in areas west of Eastwood Boulevard.

# Goals, Principles & Implementation Actions

Utilities & Public Services Goal 1 – Water Conservation: Reduce water waste.

Utilities & Public Services Principle 1.1 – Water Conservation: Ensure development laws are up to date with best management water conservation practices and do not stimulate water waste.

Utilities & Public Services Action Item 1.1.1 – Water Conservation: Review the county's land use ordinances and modify any that promote the inefficient use of water.

Utilities & Public Services Principle 1.2 – Water Conservation: Pursue opportunities, programs, and development regulations that will stimulate water conservation.

Utilities & Public Services Action Item 1.2.1 – Water Conservation: Cooperate and collaborate with the State of Utah and Weber Basin Water Conservancy District to achieve regional and state conservation goals.

Utilities & Public Services Action Item 1.2.2 – Water Conservation: Require water-wise educational signage to be posted above sinks in public restrooms and other facilities in which the public can access culinary water.

Utilities & Public Services Action Item 1.2.3 – Water Conservation: Collaborating with the State of Utah and the Weber Basin Water Conservancy District, consider conducting a robust public education campaign that provides continual water-wise public messaging. Work create programs to educate school-aged children about water conservation. Provide home maintenance funds to encourage the replacement of old or leaky plumbing or infrastructure.

Utilities & Public Services Action Item 1.2.4 – Water Conservation: For site design review, reconsider and find a balance between water conservation and vegetation requirements. Consider also the urban heat islands effects of areas without sufficient landscaped area. Consider planting and preserving healthy trees that have a reasonable water requirement or are resistant to dry soil conditions.

Utilities & Public Services Action Item 1.2.5 – Water Conservation: Require water-wise landscaping within parkstrips along public rights-of-way. Encourage and incentivize water-wise landscaping and drip irrigation for residential development. Support and promote turf buy-back programs.

Utilities & Public Services Action Item 1.2.6 – Water Conservation: Continue to support the State's requirement to meter both culinary and secondary water connections. Encourage tiered fees that will financially discourage water waste.

Utilities & Public Services Principle 1.3 – Water Conservation: Pursue opportunities to eliminate wasted water during the routine operations of county government.

Utilities & Public Services Action Item 1.3.1 – Water Conservation: Remove turf grass and replace with water-wise vegetation. Replace sprinklers with targeted drip or trickle irrigation emitters. In the case of the parks, reseed or allow turf grass areas to return to grasses that are native to the area.

Utilities & Public Services Action Item 1.3.2 – Water Conservation: Where turf is needed or desired, as in the case of recreational playing fields, replace grass with artificial turf. Maintain operational budget for routine replacement of damaged artificial turf. Ensure turf allows for inplace percolation into the groundwater system below.

Utilities & Public Services Action Item 1.3.3 – Water Conservation: For buildings that are cooling using evaporative water cooling, such as the Weber Center, consider upgrading to a refrigerant-based system.

Utilities & Public Services Action Item 1.3.4 – Water Conservation: Replace water spigots and faucets – especially those used by the public – with self-closing valves. Ensure motion-activated faucets turn off right after use. These improvements will help eliminate running water unless actively in use. Publicly accessible water spigots and faucets should be signed with water-wise educational principles to remind users to use only what they need.

Utilities & Public Services Action Item 1.3.5 – Water Conservation: As infrastructure improvements are made, replace wastewater pipes that are inadequately sized so toilets do not need to be flushed multiple times to drain effluent.

Utilities & Public Services Action Item 1.3.6 – Water Conservation: Retune motion sensitivity of motion activated toilets to not activate while in use.

Utilities & Public Services Goal 2 – Water Service: Ensure water services are efficiently provided throughout the planning area.

Utilities & Public Services Principle 2.1 – Water Service: Ensure both culinary and secondary water services are expanded to and adequate for all properties in the Western Weber Planning Area.

Utilities & Public Services Action Item 2.1.1 – Water Service: Promote and encourage the consolidation of culinary and secondary water services. Consider development regulations that may stimulate this.

Utilities & Public Services Action Item 2.1.2 – Water Service: Maintain development regulations that will promote the expansion of consolidated secondary water services to all of West Central Weber. Require escrow funds or installation of dry lines, where appropriate, in areas to which the secondary water system has not yet expanded.

Utilities & Public Services Action Item 2.1.3 – Water Service: Ensure that supply of secondary and culinary water services keeps pace with the demand. Collaborate with the service providers to verify water concurrency prior to development approval.

Utilities & Public Services Action Item 2.1.4 – Water Service: Ensure that developers pay their fair share of secondary and culinary water infrastructure needed to serve new development.

**Utilities & Public Services Action Item 2.1.5 – Water Service.** When appropriate, approval of a rezone should also require each new development that will not be immediately provided water service by a local water district to enter into a development agreement that restricts future owner's right to protest future annexation into a water district.

Utilities & Public Services Action Item 2.1.6 – Water Service. Seek opportunities to encourage and support providing better secondary water pressure for the Uintah Highlands area.

Utilities & Public Services Principle 2.2 – Water Service: Assist and cooperate with the State and Weber Basin Water Conservancy District to achieve regional and state-wide water goals.

Utilities & Public Services Action Item 2.2.1 – Water Service: Support and find opportunities to implement the plan to tap water resources on the Bear River and other water resources outside the Weber River Basin. Encourage the 100-foot wide water pipeline corridor from the Bear River Project to be located within a consolidated utility corridor as depicted on Map X.

Utilities & Public Services Action Item 2.2.2 – Water Service: Stay apprised of the State's Water Resources Plan as it evolves over time, and pursue opportunities to implement it.

Utilities & Public Services Principle 2.3 – Water Service: Encourage and help facilitate water conservation efforts for local irrigation entities and users.

Utilities & Public Services Action Item 2.3.1 – Water Service: Encourage and find opportunities to promote undergrounding ditches and canals within a sealed piped system. Encourage these systems to allow rights/shares to be transferred from the ditch system for other uses. Encourage these systems to become pressurized over time to mitigate any concerns over diminished headwater.

Utilities & Public Services Action Item 2.3.2 – Water Service: Pursue opportunities to encourage agricultural operators to use drip or trickle irrigation, or alternative water conserving irrigation methods.

Utilities & Public Services Goal 3 – Wastewater: Ensure sewer services are efficiently provided throughout the planning area.

Utilities & Public Services Principle 3.1 – Wastewater: Ensure sewer service is efficiently provided to all properties in the Western Weber Planning Area.

**Utilities & Public Services Action Item 3.1.1 – Wastewater:** When appropriate, approval of a rezone should also require each new development that will not be immediately provided sewer service by a local sewer district to enter into a development agreement that restricts future owners' right to protest future annexation into a sewer district.

Utilities & Public Services Action Item 3.1.2 – Wastewater: Encourage and provide for the eventual creation of a sewer service district for the entire West Central Weber area for the efficient management of sewer service. Encourage the Little Mountain Service Area to be absorbed into this new district.

Utilities & Public Services Action Item 3.1.3 – Wastewater: Revise sewer master plan to address more service areas and lift stations west of the Weber River.

**Utilities & Public Services Action Item 3.1.4 – Wastewater:** Plan cohesive sewer infrastructure that routes wastewater to Central Weber's treatment facility.

Utilities & Public Services Action Item 3.1.5 – Wastewater: Discourage, or consider prohibiting, septic drainfield systems in the planning area under most circumstances.

Utilities & Public Services Principle 3.1 – Wastewater Service: Pursue opportunities for wastewater reclamation and reuse as secondary water.

## Utilities & Public Services Goal 4 – Stormwater: Improve surface and stormwater management.

Utilities & Public Services Principle 4.1 – Stormwater: Provide effective and efficient storm water management.

**Utilities & Public Services Action Item 4.1.1 – Stormwater:** Cooperate and collaborate stormwater management facilities with cities in Weber County. Pursue cross-jurisdictional solutions that protect downstream landowners from unpredictable stormwater inundation.

Utilities & Public Services Action Item 4.1.2 – Stormwater: Create a special stormwater district similar to that of Salt Lake County for the long term cross-jurisdictional operations and maintenance of stormwater.

Utilities & Public Services Action Item 4.1.3 – Stormwater: Promote site-specific landscape design that decreases stormwater runoff or runoff of water used for irrigation.

Utilities & Public Services Goal 5 – Electricity, Data, and Gas: Promote effective, efficient, and community friendly electricity, data, and gas facilities.

Utilities & Public Services Principle 5.1 – Electricity, Data, and Gas: Preserve utility corridors for future utility opportunities.

Utilities & Public Services Action Item 5.1.1 – Electricity, Data, and Gas: Provide utility corridors in which new transmission lines may be located. Use these corridors for other types of utilities as may be appropriate.

Utilities & Public Services Action Item 5.2.1 – Electricity, Data, and Gas: Use the existing power transmission corridor at approximately 3000 West as a north/south utility colocation corridor. Also use the North Legacy Highway alignment as a north/south utility colocation corridor. For an east/west corridor, use a corridor that runs along and parallel to the existing Union Pacific Railroad. Require new major utility facilities to locate in these corridors.

Utilities & Public Services Principle 5.2 - Electricity, Data, and Gas: Locate utilities below ground.

Utilities & Public Services Action Item 5.2.1 – Electricity, Data, and Gas: Instead of unsightly and potentially dangerous overhead lines, as development occurs require all existing and new lines on a property to be undergrounded.

Utilities & Public Services Principle 5.3 - Electricity, Data, and Gas: Encourage renewable resources.

**Utilities & Public Services Action Item 5.3.1 – Electricity, Data, and Gas:** Encourage and when possible incentivize the installation of renewable energy facilities including photovoltaic solar panels and the reclamation and reuse of offgassing.

### Utilities & Public Services Goal 6: Provide consistent levels of service for public safety.

Utilities & Public Services Principle 6.1: As the planning area continues to grow, public safety services should grow proportionately.

Utilities & Public Services Principle 6.2: Educate the public about fire safety.

Utilities & Public Services Action Item 6.2.1: Especially in the Uintah Highlands area, provide education about the Utah Wildland Urban Interface Code. Amend development ordinances to require notice of proximity to the interface.

Utilities & Public Services Action Item 6.2.2: Provide education on fire-wise development, including building materials, landscaping, and defensible space.

Utilities & Public Services Action Item 6.2.3: Evaluate the effects of current ordinances as they relate to fire access and the allowance of development on a terminal street system.

Utilities & Public Services Action Item 6.2.4: Ensure that all development has adequate fire flow and fire flow storage.

Utilities & Public Services Principle 6.3: Maintain the ability to respond promptly, efficiently, and effectively in the event of a major natural or human-caused disaster.

Utilities & Public Services Action Item 6.3.1: Conduct ongoing public outreach regarding procedures and plans to be followed in the event of an emergency.

Utilities & Public Services Action Item 6.3.2: Provide funding or programs such as the Community Emergency Response Team to conduct public education about emergency preparedness for all types of emergencies.

Utilities & Public Services Goal 7: Provide better coordination with the Weber School District for future development.

Utilities & Public Services Principle 7.1: As growth occurs, consider the needs of the school district.

Utilities & Public Services Action Item 7.1.1: As growth occurs incrementally, collaborate with authorities in the Weber School District to pursue mutually beneficial school sites and school infrastructure.

Utilities & Public Services Action Item 7.1.2: Consider supporting slightly greater housing densities near existing or planned school sites.

Utilities & Public Services Action Item 7.1.3: Ensure large-acreage school sites have appropriate community circulation around and, if appropriate to meet the requirements of development codes, through the school site.

# <u>Maps</u>

Map X: Utility Corridors

Map X: Sewer Master Plan

Map X: Water Courses

Map X: Stormwater Plan

# **Chapter 8: Environment & Resource Management**

# Vision

The county desires to protect and plan for the appropriate management of valuable public resources within its jurisdiction. The five-core resources identified as having greatest importance are recreation and tourism, water quality and hydrology, water rights, land use, and agriculture, however the county recognizes the many other resources of environmental, human, and economic significance, and desires the appropriate management of all resources to provide for the betterment of its residents as well as the residents of the state.

# **Existing and Projected Conditions**

Among other things, this chapter is intended to satisfy the County Resource Management Plan requirements of the State's County Land Use Management Act21. This chapter borrows substantially from the 2017 Western Weber County Resource Management Plan, adopted as part of Western Weber Planning Area's general plan on August 8, 2017,<sup>22</sup> prepared by Weber County with assistance from Logan Simpson.

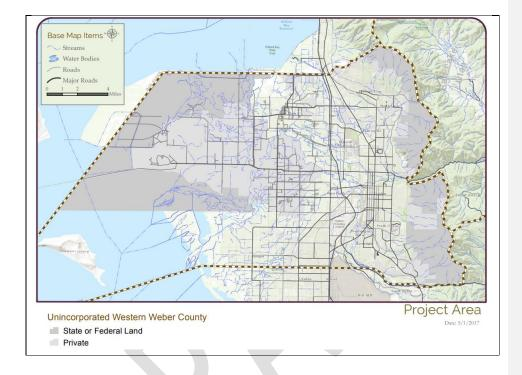
This plan predominantly applies to the governance of resources that are located on public lands, but occasionally crosses over to the management of resources on private lands.

Map X: Weber County Resource Management Project Area



<sup>&</sup>lt;sup>21</sup> State of Utah Code Section 17-27a-401

<sup>&</sup>lt;sup>22</sup> Weber County. (2017, August 8). *Western Weber County Resource Management Plan.* Western Weber General Plans. https://www.webercountyutah.gov/planning/western\_weber\_plans.php



Within the Western Weber Planning Area are approximately 16,000 acres of National Forest lands, 10,000 acres within the Bear River Migratory Bird Refuge managed by the U.S. Fish and Wildlife Service, and approximately 412 acres owned by the U.S. Department of Defense in the southwestern Little Mountain area.

There are also approximately 71,000 acres of State of Utah owned lands in the planning area, which include the Harold Crane State Wildlife Management Area (2,629 acres) and the bed of Great Salt Lake. The Utah State and Institutional Trust Lands Administration (SITLA) owns approximately 5 acres in the planning area.

The Forest Service is required to coordinate "...with the land and resource management planning processes of State and local governments" in their land planning efforts. (16 U.S.C. §1604(a)) The Forest Service's planning regulations state that "the Responsible [Forest Service] Official must provide opportunities for the coordination of Forest Service planning efforts...with those of other resource management agencies." Furthermore, the agency's planning regulations provide that "the Responsible Official should seek assistance, where appropriate, from other state and local governments...to help address management issues or opportunities." (36 C.F.R. 219.9) Although there is no explicit parallel requirement for consistency of Forest Service plans with plans of state, local and tribal governments as that contained within FLPMA for the BLM Resource Management Plans, the Forest Service is required to "discuss any inconsistency" between the proposed plan's provision and "any approved State or local plan and laws." Further, if any inconsistencies exist, the plan must "describe the extent to which the [Forest Service] would reconcile its proposed action with the plan or law." (40 C.F.R. §1506.2(d))

The planning team saw value in looking at all resources identified more holistically to develop statements of desired future conditions (goals), policies and implementation, where appropriate, that would be applicable regardless of land ownership, jurisdiction, or responsible management entity.

# West Central Weber

Nearly 45,000 acres of West Central Weber are occupied by the shoreline and bed of Great Salt Lake, and are under the management of the Utah Division of Wildlife Resources and the Division of Forestry Fire and State Lands. Management of these areas provides for recreation, wildlife habitat, and a variety of other uses and values, and is important to the residents of the planning area and the County as a whole.

## Mountainside Area

The unincorporated area north and east of the Urbanized Wasatch front, but west of the Ogden Valley Planning Area, lies in the foothills and western slopes of the Wasatch Mountains and is primarily in the Uinta-Wasatch-Cache National Forest, in the Ogden Ranger District. For the purposes of this chapter, this area will be referred to as the Mountainside area. The Uintah-Wasatch-Cache National Forest is managed pursuant to the 2003 Revised Wasatch-Cache National Forest Management Plan. Specific management directions are provided for the North Wasatch Ogden Valley Management Area, which includes the Mountainside area.

Road access into the National Forest is limited to the North Ogden and Ogden Canyons. All other access to the National Forest in the planning area is via non-motorized trails. The western slopes of the Wasatch Mountains have provided recreational opportunities primarily in the form of hiking and hunting, as no designated ATV routes or campgrounds are present. The only motorized route open to motorcycles is the Skyline trail that spans the approximate ridge of the Lewis Peak Mountain and runs from the Ogden Canyon to the North Ogden Divide Road.

In 2017, when this chapter was initially drafter as a stand-alone photos/640x480/1200537\_6.jpg resource management plan, stakeholders identified the following five key resources of greatest importance to the County:

- Recreation and Tourism
- Water Quality and Hydrology
- Water Rights
- Land Use
- Agriculture

According to the 2003 West Central Weber County General Plan, the areas of greatest interest to the residents of West Central Weber are agriculture, land use, water rights and recreation. Given these management priorities and the management direction provided in the 2003 Revised Wasatch-Cache National Forest Management Plan which



First camp of the Survey, at Ogden, Weber County, Utah

Source: U.S. National Archives and Records



View of the Wasatch Mountains from Plain City Source: http://assets.utahrealestate.com/ photos/640x480/1200537\_6.jpg

governs most of the Mountainside area, this chapter groups all resource elements required to be addressed by state law into five general categories: Land Resources, Water Resources, Recreation Resources, Wildlife Resources, and Socio-Economic Resources. Each section presents a description of the resource and the current resource management setting; a description of relevant socio-economic effects of resource management; and the desired future management conditions.

## Land Resources

This Land Resources section addresses land use; agriculture; livestock and grazing; irrigation; mining; mineral resources; energy resources; fire management; noxious weeds; forest management; land access; wilderness and wild and scenic rivers. These topics are further combined into subsections that group resources logically and in a manner that complements the structure of the body of the 2003 General Plan.

## Land Use and Land Access

The 2015 census estimated a population of 238,682 in Weber County, a 23% increase from 2000 (196,553). Most of that growth in population occurred in the incorporated areas of the County. The area of West Central Weber County illustrated in Figure 1 is assumed to be home to approximately three percent of the total Weber County population or approximately 7,099 in 2015.

## West Central Weber

There are two State wildlife management areas and a portion of Great Salt Lake that contribute both habitat and recreational values. It should also be noted that the main mining activity in the planning area, salt extraction, is taking place on Utah sovereign lands.

The resources of Great Salt Lake and the underlying lake bed are managed by the Utah Division of Forestry, Fire and State Lands (FF&SL) pursuant to the 2013 Great Salt Lake Comprehensive Management Plan. The Comprehensive Management Plan provides:

"The framework for sovereign land management is found in the Utah Constitution (Article XX), state statute (primarily Chapter 65A-10), and administrative rule (UTAH ADMIN. CODE R652). The constitution accepts sovereign lands to be held in trust for the people and managed for the purposes for which the lands were acquired. UTAH CODE § 65A-2-1 states that "The division [FFSL] shall administer state lands under comprehensive land management programs using multiple-use, sustained-yield principles." Briefly stated, the overarching management objectives of FFSL are to protect and sustain the trust resources and to provide for reasonable beneficial uses of those resources, consistent with their long- term protection and conservation. This means that FFSL will manage GSL's sovereign land resources under multiple-use sustained yield principles, implementing legislative policies and accommodating public and private uses to the extent that those policies and uses do not compromise Public Trust obligations (UTAH CODE § 65A-10-1) and economic and environmental sustainability is maintained. Any beneficial use of Public Trust resources is ancillary to long-term conservation of resources."

The Division of FFSL has established five management classes for Great Salt Lake resources. West Central Weber includes sovereign lands designated for management under Classes 1 (the salt mining lease areas) and 6 (the wildlife management areas), as follows:

Class 1: Managed to Protect Existing Resource Development Use. Lands under this classification include the area around Antelope Island delegated to DSPR for recreation management, the area around Saltair and GSL Marina, existing mineral extraction lease areas, and areas under special use lease for brine shrimp cyst harvest activities. These lands would be open to oil and gas leasing, but no surface occupancy would be allowed in the recreation areas.

Class 6: Managed to Protect Existing Resource Preservation Uses. This classification covers existing WMAs. Lands would be available for oil and gas leasing with no surface occupancy.

A key component to all land resources, as well as to land use and access, is the Public Land Survey System and its accessories (PLSS). The monuments of the PLSS are essential in determining the horizontal and vertical locations, areas, and boundaries of all Federal, State, and private properties including their natural resources and easements. Proper maintenance and reestablishment of the PLSS is critical to the proper management of land resources as well as land use and access. Current estimates suggest that 58% of the PLSS in West Central Weber have been destroyed and are missing.

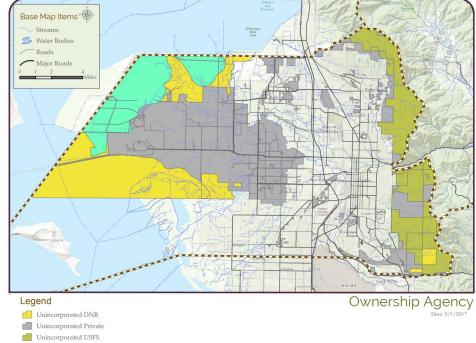
## Mountainside Area

Unincorporated USFWS

Land uses in the Mountainside area include limited residential uses in the foothills between the incorporated areas and the National Forest, public water storage reservoirs, some limited gravel mining and the National Forest itself.

Vehicular access into the National Forest in the study area is limited to Ogden Canyon (SR 39) and North Ogden Canyon (SR 569). Travel routes within the Forest are managed pursuant to the 2016 Ogden Ranger District Travel Management Plan. The only travel route open to motorized vehicles in the study area is





the Skyline Trail, which is located along the Wasatch Mountain ridgeline on the eastern boundary of the Mountainside area, and is open to motorcycles only. The Skyline Trail is accessible from both the North Ogden and Ogden Canyon highways. Non-motorized access to and within the National Forest is available via a number of recreational trails in the study area.

Agriculture, Livestock, Grazing, Irrigation and Predator Control

### West Central Weber

As reported in the 2003 General Plan, agriculture is the dominant land use in West Central Weber. All of the agricultural operations in West Central Weber are located on private lands. Many parcels in the western part of Weber County are small "ranchettes" of 5 to 10 acres. In 2002, approximately 28,116 acres of land were in agricultural use, for grazing of cattle and horses, crop production (alfalfa, hay, small grains, such as, oats, wheat, and barley), and dairy operations (16 operations and approximately 2,765 dairy cows). With the growth of population in the County since 2002, the number of acres in agricultural uses in West Central Weber has decreased to 27,743 acres, 2 percent less than in 2002. Additionally, there are approximately 3,818 acres in Agricultural Protection Areas.

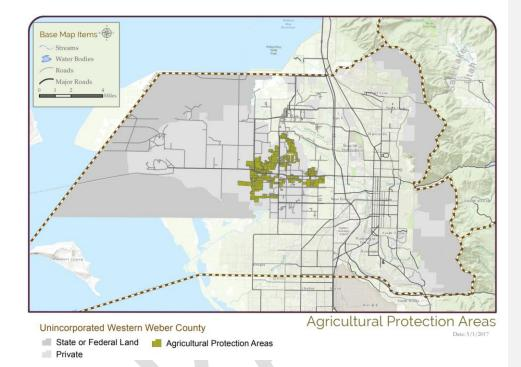
In 2013, the Weber Conservation District published the Weber County Resource Assessment that identifies agricultural land preservation and sustainability as one of five priorities for the District. The Resource Assessment also contains recommendations for implementation steps toward those ends.

Agricultural operations in West Central Weber are dependent on a network of irrigation ditches and canals. A map of the existing and proposed irrigation ditches and canals that serve the planning area is available on the WFRC website. While many irrigation ditches in West Central Weber have been converted to pressurized pipe, open canals and ditches remain important to the continued viability of agricultural operations.

## Mountainside Area

The bulk of the private land in the Mountainside area is currently zoned A-1, F-40, with a little bit of RE-20 and RE-15 in the most populous area of Uintah Highlands.





# **Predator Control**

Predator control in the planning area is managed by the Utah Division of Wildlife Resources (UDWR) and the U.S. Department of Agriculture Wildlife Services, and includes a coyote removal program. For more information on predator control, see the UDWR, USDA-APHIS, and WFRC websites.

# Mining, Mineral Resources and Energy Resources

Within the planning area are several sand, gravel and rock aggregate operations which are located on private property and are owned by the surface property owners. Most of the operations are grouped into two primary areas. One is at the mouth of Weber Canyon and spans several different jurisdictions, and the other is along the foothills on the northern county boundary, which spans into Box Elder County.

The main mining activity in the planning area is salt extraction from large evaporation ponds on State sovereign lands on the bed of Great Salt Lake. There are no other State-permitted metal or leasable mineral mines in the planning area.

No energy minerals are extracted in the planning area, but there are four hydropower generating plants and there is potential for geothermal power development. Other renewable energy

Source: Utah Division of Wildlife Resources

resources, such as solar and wind power, have potential for private or small-scale commercial uses in the planning area, but large-scale power generation in the planning area is unlikely because most of the available lands are privately owned, and are currently in agricultural or residential uses.

# **Fire Management and Noxious Weeds**

# Fire Management

In Utah the State legislature tasked the Utah Division of Forestry, Fire, and State Lands (DFFSL) to devise a Comprehensive Statewide Wildland Fire Prevention, Preparedness, and Suppression policy known as SB-56. Under this plan, a master cooperative wildland fire management and Stafford Act response agreement is signed each year between numerous federal land management agencies and the State of Utah for cooperation during wildland fire incidents that occur throughout the state. Weber County is within the service area of the Northern Utah Interagency Fire Center (NUIFC), located in Draper. NUIFC is a joint dispatch center operated through cooperation among the Bureau of Land Management, U.S. Forest Service and the State of Utah Division of Forestry Fire and State Lands. NUIFC is responsible for dispatching and coordination of wildfires (averaging 500 fires per/year) and incidents for approximately 15 million acres located in Box Elder, Cache, Rich, Tooele, Weber, Morgan, Davis, Duchesne, Juab, Sanpete, Salt Lake, Summit, Wasatch and Utah Counties. From the WFRC Resource Management website:

"Response to fire incidents relies on proper oversight, guidance, and partnership among a variety of trained professional organizations. Establishing a fire management system is a critical step in protecting communities both urban and rural. Fire management refers to the principles and actions to control, extinguish, use, or influence fire for the protection or enhancement of resources as it pertains to wildlands. It involves a multiple-objective approach strategy including ecosystem restoration, community preparedness, and wildfire response."

## Noxious Weeds

From the 2013 Natural Resource Conservation Service (NRCS) Weber County Resource Assessment:

"Both noxious and invasive weeds are competitive non-native species that are introduced into environments where they readily adapt and reproduce prolifically. They negatively affect agricultural lands, forests, nature preserves, stream banks, private lands, and parks. If left unmanaged, weeds can quickly dominate a land-scape and crowd out native plants, thus reducing forage for animals and increasing the risk of wildfire...In addition noxious weeds, such as purple loosestrife and non-native phragmites, have infested many of the irrigation delivery systems in the county, created difficulties with conveyance, and reduced the amount of available water."

Many species of exotic and invasive weeds exist in the Utah. The Utah Noxious Weed Act of 2008 defined 28 noxious weed species into three prioritization categories. In December 2015 the official State Noxious Weed list was updated to include 54 species and prioritization categories were modified to include five categories of priority for action.

State land managers, local governments, and property owners are responsible for controlling weed species on the state's noxious weeds list, and local weed species of concern if necessary. Weed control includes both lands under local management (roads, right-of-ways, parks, etc.) as well as enforcing weed laws on private lands. State law provides county weed managers the right to treat weeds on private lands (assuming proper notice is provided) if the landowner is unwilling or unable to treat the problem, and to seek reimbursement or apply liens for the work.



The local weed control program for the planning area is the Weber County Weed Department. County weed boards are responsible for the formulation and implementation of county-wide coordinated noxious weed control programs designed to prevent and control noxious weeds within its county. The Weber Conservation District has recently become the Weber County weed board. A Weber-County-specific weed control assessment is available from the Utah Association of Conservation Districts (UACD) and the federal Natural Resource Conservation Service (NRCS): Weber County Resource Assessment (2013).

# **Forest Management**

Approximately 16,000 acres in the eastern portion of the study area are within the Uinta-Wasatch-Cache National Forest. The National Forest in the planning area is managed in accordance with the 2003 Revised Wasatch-Cache National Forest Management Plan (the Forest Plan). The Forest Plan provides management directions for the North Wasatch Ogden Valley Management Area which includes the planning area.

With regard to timber management, the Forest Plan provides as follows:

"Although there are no capable available timberlands in the area, there are needs for reducing fuels and providing buffers adjacent to interface communities. If economic use can be made of any of the fuel materials, there may be potential for some type of commercial harvest."

With regard to Wild and Scenic Rivers, the Forest Plan provides:

"The Left Fork South Fork Ogden River (Frost Canyon/Bear Canyon confluence to Causey Reservoir for scenery values) will be managed to protect the values that made it eligible in the inventory. Activities within the corridor will maintain a "Wild" classification."

With regard to roadless areas, the Forest Plan provides as follows:

"All the roadless areas on the Ogden Ranger District (Burch, Lewis, and Willard Peak) will maintain or mostly maintain roadless values. They will be closed to winter motorized use with exception of a limited portion of the east side of the Willard Peak Roadless Area. Burch Creek Roadless Area will be managed to mostly maintain roadless values while continuing to provide non-motorized, relatively rugged dispersed recreation opportunities. Any proposal for special uses in the area must consider the prohibition on road construction and potential impacts to roadless characteristics."

There is no designated wilderness, nor are there designated wild and scenic rivers, in the planning area. The management prescriptions for other National Forest resources in the planning area, such as wildlife, water and recreation resources, are discussed in each resource section.

## Water Resources

This Water Resources section addresses water rights; water quality and hydrology; and flood plains and river terraces.

## Water Rights

Water rights in the planning area have been fully adjudicated, and are managed according to the rules of the Utah State Engineer. No additional water is available for appropriation, so new development must rely on existing water rights.

## Water Quality and Hydrology

Water quality in Utah is regulated by the Utah Division of Water Quality (UDWQ) through the issuance of permits to discharge to surface waters in the State. In general, surface and ground water quality in the planning area is good. The Ogden River in the planning area is classified by the UDWQ in Assessment Category 1, that it supports all designated uses, which include Primary Contact Recreation, Cold Water Aquatic Life, and



Source: Leia Larson, The Standard Examiner

Agricultural Uses. The Weber River in the planning area is in Assessment Category 5, and requires additional reductions in pollution from non-point sources, such as storm water and overland flows, but is meeting its designated uses which include Secondary Contact Recreation, Cold Water Aquatic Life, and Agricultural Uses.

The Uinta-Wasatch-Cache National Forest Management Plan addresses water quality management as follows:

"Watershed protection for quality water and normal flow regimes along with maintenance of undeveloped character will continue to be a primary emphasis in all management decisions regarding this area of highly intermingled private/public urban/wildlands. Any disturbance or development must consider watershed integrity and susceptibility to debris flows that can originate on National Forest System lands... In general, recreation will be managed with watershed condition as a priority. User-created trails within riparian areas will be evaluated and relocated and/or designed, armored and adequately drained to reduce impacts to streams while allowing access for



Source: Steve Baker, The Deseret News

recreation. Trail alignments will be corrected to prevent excessive erosion while continuing to provide access."

Water supply in the planning area is from both surface sources and groundwater wells. Although water supplies for current uses are thought to be adequate, localized areas of groundwater table depression occur at some locations. One major water supplier, the Weber Basin Water Conservancy District, provides both culinary and secondary (non-potable) water service in the planning area. The Weber Basin Water Conservancy District has developed a supply and demand plan and conducts on-going water resource planning to ensure adequate water supplies in the planning area.

### Flood Plains and River Terraces

Flood plains and river terraces can both provide wildlife habitats and pose threats to land development. The Federal Emergency Management Agency (FEMA) provides maps of areas of potential flooding so that community officials, emergency responders, and the general public can be informed and plan accordingly to avoid or reduce impacts from floods. The flood hazard maps are used to guide development and reduce risk by avoiding flood hazard areas, or by applying special restrictions and development standards for flood areas. Weber County has adopted the FEMA maps and implemented flood protection regulations.

The floodplain of Great Salt Lake is considered to be the lakeshore elevation of 4,217 feet above sea level. Special development restrictions for areas below 4,217' have been adopted by cities and Weber County in the planning area.

# **Recreation Resources**

This section discusses recreation and tourism in the planning area. The 2003 West Central Weber County General Plan reports that, during the planning process, "Many people expressed a desire for developed public parks (with playing fields, pavilions, playgrounds, tennis courts), a variety of trails including pedestrian, bicycle and equestrian trails, recreation facilities such as a recreation center and other developed facilities, and a library. Some suggested that utility easements are good locations for trails and bike paths; others felt that canals are too dangerous for use as trails. The concept of a "river walk" was mentioned, but those with property directly on the river were opposed to trails development along the river. It was suggested that the river flood plain should be purchased and held in public ownership."

Within the 2003 General Plan area, one public park of 5.75 acres is located in the Reese Township. This park is under the jurisdiction of West Warren Park Service District Numbers 5 and 6. Three other private parks are owned and managed by the LDS Church and are not open to the general public. These include Warren LDS Bowery, West Weber LDS Park, and Taylor LDS Park. The LDS Church may allow their parks to be used by the general public, however a "hold harmless" agreement must be executed between the Board of Weber County Commissioners and the LDS Church. No such agreement was on file as of 2002.

The National Forest in the Mountainside area provides a variety of recreational opportunities, including hiking, biking, climbing, back-country skiing, hunting and other outdoor pursuits. The 2003 Forest Plan states;

"Trails and trailheads will be designed to support year-round use where possible. A connection for the Bonneville Shoreline Trail will be created through the North Ogden area in cooperation with the cities of North Ogden, Pleasant View and Willard. Needed access and rights of way will be maintained or acquired to complete the Bonneville Shoreline trail along the Wasatch Front. Public access to National Forest in Davis and Weber Counties will be a priority to maintain or obtain, as development continues from Fruit Heights, Kaysville, Ogden, North Ogden, Pleasant View and Ogden Valley. The Ogden front will continue to be closed to winter motorized use providing non-motorized designated trail opportunities while providing maximum protection to these high value watersheds. Opportunities for limited summer motorized use on designated routes (Skyline Trail/Great Western Trail in Lewis Peak Area)."

The Forest Plan goes on to provide; "The roadless areas from Willard to Ogden Canyon will provide non-motorized recreation opportunities in winter except from east of the road to Willard Peak to the Weber-Box Elder County line, which will be open for winter motorized uses."

Some land in Malan's Basin to the east of Ogden is privately owned, and offers private recreation opportunities. Ogden City is positioning itself as a recreation and tourism destination, with most recreational opportunities occurring on the National Forest. Like other Wasatch Front communities, Ogden and other municipalities in the planning area are dependent on recreational access to the National Forest to promote themselves as "lifestyle" communities as well as recreation destinations. Management challenges mentioned include obtaining permits for

events on national Forest lands, and obtaining guiding and outfitting permits for use of National Forest lands.


# Wildlife Resources

The shoreline of Great Salt Lake contains large areas of wetlands and riparian areas that provide significant habitat for a variety of wildlife species. Within the planning area, approximately 10,000 acres are within the Bear River Migratory Bird Refuge managed by the U.S. Fish and Wildlife Service primarily for the protection of migratory birds that pass through the wetlands of Great Salt Lake each year. There are also approximately 71,000 acres of State of Utah owned lands in the planning area, which include the Harold Crane State Wildlife Management Area (2,629 acres) and the bed of Great Salt Lake. The existing wildlife and waterfowl management areas are zoned S-1 and remain unchanged. Management plans for wildlife management areas are reviewed by the Resource Advisory Council, which makes recommendations jurisdictional agencies regarding wildlife management plans.



Source: David Lewis courtesy of Utah Division of Wildlife Resources

to



"Maintenance of the broad scale, regionally significant north-south wildlife corridor in this Management Area with connections to the north and southeast will be a priority in all management decisions. Big game winter ranges (generally below 7,000 feet) that occur along the entire western boundary of the Management Area and abutting Ogden Valley will be protected and enhanced, recognizing these become more valuable and important as urban encroachment continues into previously undeveloped areas. Browse species age classes here will be maintained with a higher proportion of older age classes than in other areas to provide browse above the snow. Big game use will be monitored in cooperation



Source: Mike Keller courtesy of Utah Division of Wildlife Resources

with

the Utah Division of Wildlife Resources to ensure population management prevents habitat deterioration."

<sup>23</sup> Need citation

With regard to aquatic resources, the Forest Management Plan provides<sup>24</sup>:

"Trout Habitat- Aquatic habitats in Wheeler Creek, South Fork Ogden River, and Ogden River will be managed to maintain cool, clear water and well-vegetated stream banks for cover and bank protection. Instream cover, in the form of deep pools and structures such as boulders and logs, will be maintained and their value recognized. Water temperature will be preserved through wellvegetated banks."

# Socio-Economic Resources

This section addresses cultural, historical, geological and paleontological resources; law enforcement; economic considerations; and air quality.



Great Salt Lake Source: Home Stacks

<sup>24</sup> Need citation

# Cultural, Historical, Geological and Paleontological Resources

A large number of prehistoric occupation sites have been identified along the shoreline of Great Salt Lake. In the shoreline adjacent to the Bear River marshes, a number of burials of prehistoric human burials have also been identified. Although there has been a great deal of historic activity around the Lake, beginning with fur trappers who passed by and utilization of the Lake's resources by area pioneers, there is little in the way of historic structures or sites in West Central Weber. State and Federal law require the protection of prehistoric and historic cultural resources and Native American human remains.

The Heritage Resources section of the Uinta-Wasatch-Cache National Forest Management Plan in the Mountainside planning area provides:

"Inventory efforts will continue to document the American Indian sites as well as the early European settlement of the area. Through potential partnerships with the Utah State University and Weber State University, high altitude archaeology investigations along the Wasatch Front will be emphasized."

Maps and publications regarding the geologic resources and geologic hazards of the planning area are available on the website of the Utah Geological Survey at geology.utah.gov. The 2013 Great Salt Lake Comprehensive Management Plan also provides information on geologic hazards along the shoreline of Great Salt Lake.

## **Law Enforcement**

General law-enforcement in the planning area is provided by the Weber County Sheriff's Office. Conservation officers with the Utah Division of Wildlife Resources provide patrol and enforcement services in the area's wildlife management areas. The use of the National Forest in the Mountainside area is limited in scope. However, officers and special agents with the U.S. Forest Service are cross-deputized as Weber County Deputies by the Sheriff. When taking enforcement actions relevant to Utah State law, Forest Service law enforcement officers are permitted to do so under the direction and in cooperation with the Weber County Sheriff. They may also enforce federal law as necessary and appropriate. This partnership has resulted in good communication and coordination among law enforcement agencies in the planning area.

## **Economic Considerations**

Weber County's economy is based on natural resources, business development, and recreational and tourist attractions. In 2012, Weber County as a whole had 117,415 acres of farmland, which produced \$39,872,000 in sales. In 2009 agriculture is estimated to have contributed \$83.7 million dollars in economic activity for the County as a whole. The main crops produced in Weber County are alfalfa, grain, corn silage, and pasture. Weber County's forests and mineral deposits have allowed diversification of its economy. In 2013 the mining industry produced \$3,034,101 in sales revenues, primarily from salt production in West Central Weber.

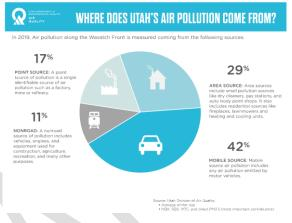
Recreation is also an important contributor to economic activity in the study area. Visit Ogden, the non-profit visitor and tourism organization, promotes visitation to Ogden and Weber County by highlighting events, sights and recreational opportunities, among other attractions.

# **Air Quality**

The Clean Air Act Amendments of 1990 established three designations for areas based on how ambient air quality conditions compare to the National Ambient Air Quality Standards (NAAQS): non-attainment areas, maintenance areas, and attainment areas. Attainment (non-attainment) areas are those with air quality better (worse) than the NAAQS. If an area is designated non-attainment, the relevant air quality management agency must create and

implement a plan to reduce emissions in order to reduce concentrations below the NAAQS. The air quality management agency must maintain the plan used to meet the NAAQS and prepare a maintenance plan to keep the air clean for the next 20+ years. A maintenance area is one which was in nonattainment but reduced emissions sufficiently to meet the NAAQS. It must maintain those rules/actions that reduced emissions for a period of 10 years.

The planning area in Weber County is a nonattainment area for large particulate matter (PM10) and fine particulate matter (PM2.5). Requests have been submitted to the EPA to change Ogden City to maintenance for PM10. Plans for meeting and continuing to meet the NAAQS in these areas are found at



the Utah Department of Air Quality (DAQ) website. These plans provide relevant background, pollutant sources, and the selected control measures for each non-attainment case.

The Clean Air Act and its amendments place control of local air quality at the state level with federal oversight, provided certain criteria are met, and require state and local ambient air quality standards be equal to or lower in concentration than the NAAQS. State of Utah laws and rules regarding air quality set the state standards equal to the NAAQS. The local air quality management agency for Weber County is the Utah DAQ. Rules and policies pertaining to air quality activities and plans to achieve NAAQS attainment are set by the Utah Air Quality Board. The DAQ conducts statewide air quality monitoring and research, air emissions permitting and compliance monitoring, air quality compliance planning activities, and public education, outreach, and support programs. The DAQ also supports the Air Quality Board in fulfilling its purposes.

# **Goals, Principles & Implementation Actions**

The lands and resources addressed in this are currently under management by a variety of federal, state and local agencies. In the main, the management policies and prescriptions contained in the various current land and resource management plans are supported by Weber County, with any exceptions noted specifically in this chapter. However, it is the policy of the County to request notification and an opportunity to engage with the agency when any resource jurisdictional agency is proposing to amend its management policy direction, management prescriptions, or substantive management activities.

# Land Resources

## Land Uses, Land Access, and Forest Management

Resource Management Goal 1 – Public Lands Management and Access: In West Central Weber, ensure public lands management and access strategies are in keeping with the community's character.

**Resource Management Principle 1.1 – Public Lands Management and Access:** Provide for and maintain public lands management that promote the community's vision articulated in Chapter 2: Community Character.

**Resource Management Action Item 1.1.1 – Public Lands Management and Access:** Weber County will pursue the community character and land use management objectives specified in Chapters 2 and 3 of this general plan.

**Resource Management Action Item 1.1.2 – Public Lands Management and Access:** Weber County will continue to support the shoreline management of the Great Salt Lake and related resources in a manner that promotes and protects wildlife and waterfowl, recreation uses, conservation of water and other natural minerals and resources, reduce flood and fire hazards and preserve open spaces and native vegetation.

**Resource Management Principle 1.2 – Public Lands Management and Access:** Provide for and maintain access to public lands for recreational and mineral extraction uses.

**Resource Management Action Item 1.2.1 – Public Lands Management and Access:** The County will continue to monitor and participate in future planning conducted by the State of Utah agency planning that relates to resources in West Central Weber through participation in UDWR Resource Advisory Councils, the Utah State Resource Development Coordinating Council and other interagency planning coordination entities.

**Resource Management Action Item 1.2.2 – Public Lands Management and Access:** The County desires a Western Weber trail loop that connects the old Rail Trail to and through Ogden Bay. Weber County will work with the State to address waterfowl management concerns.

Resource Management Goal 2 – Public Land Survey System: Re-establish and maintain the Public Land Survey System.

**Resource Management Principle 2.1 – Public Land Survey System:** Weber County seeks cooperation in the maintenance and re-establishment of the PLSS within all Federal lands to promote the proper management of land resources, land use, and land access.

**Resource Management Action Item 2.1.1 – Public Land Survey System:** Weber County will maintain and re-establish the PLSS within State and private lands.

**Resource Management Action Item 2.1.2 – Public Land Survey System:** Weber County will cooperate with Federal and State agencies to maintain access for surveyors to the monument locations of the PLSS on Federal and State lands.

**Resource Management Action Item 2.1.3 – Public Land Survey System:** Weber County desires any Federal and State agency to coordinate and permit with the County Surveyor's Office before engaging or allowing activities which will destroy existing monuments of the PLSS.

**Resource Management Action Item 2.1.4 – Public Land Survey System:** Weber County encourages Federal and State agencies to make the re-establishment of destroyed and missing PLSS monuments on Federal and State lands a priority.

**Resource Management Action Item 2.1.5 – Public Land Survey System:** Weber County will continue to work with the State AGRC Office to secure State funding for the rehabilitation and re-establishment of the PLSS.

Resource Management Goal 3 – Forest Management: In the Mountainside area, support the Forest Service and other applicable federal agencies to continue to manage forest lands in conjunction with and with cooperation from Weber County.

**Resource Management Principle 3.1 – Forest Management:** Continue to monitor and support the current management direction for the National Forest lands.

**Resource Management Action Item 3.1.1 – Forest Management:** Weber County will continue to support the access to National Forest lands provided for in the current Ogden District Motor Vehicle Use Map.

**Resource Management Action Item 3.1.2 – Forest Management:** Weber County will continue to engage cooperatively with the National Forest when changes in management policy or management prescriptions are being considered.

**Resource Management Principle 3.2 – Forest Management:** Maintain access to National Forest lands in the Mountainside area to support recreational uses and to access water rights points of diversion and conveyance works.

**Resource Management Action Item 3.1.1 – Forest Management:** The County will continue to monitor and participate in future planning conducted by the U.S. Forest Service and interagency planning coordination entities.

**Resource Management Action Item 3.1.2 – Forest Management:** Weber County supports the current travel management plan and limitations on vehicle access to the National Forest.

**Resource Management Action Item 3.1.3 – Forest Management:** Weber County will continue to support the Forest Service's Roadless Rule, except when scientific evidence suggests that forest management can be better suited by the creation of a temporary road that is not open or available for use by the general public.

# Agriculture, Livestock, Grazing, Irrigation and Predator Control

Resource Management Goal 4 - Agriculture: Support and protect continued agricultural operations in the County.

Resource Management Principle 4.1 – Agriculture: Continue to support agricultural protection of lands for which the landowner desires protection from the encroachment of neighboring development or non-compatible land uses.

**Resource Management Action Item 4.1.1 – Agriculture:** Existing agricultural preservation areas should be retained as they currently exist as long as they remain supported by the landowner.

**Resource Management Action Item 4.1.2 – Agriculture:** Encourage property owners who are engaged in agricultural production and business to expand agricultural protection areas whenever possible, and encourage additional property owners to commit their property to agricultural protection.

**Resource Management Action Item 4.1.3 – Agriculture:** In tandem with Land Use Action Item **X.X.**, encourage the creation of a transferable development right program or similar land conservation program that permanently preserves agricultural lands in active production. Encourage farm owners to transfer development rights from their farms to more suitable properties near available infrastructure and services. Work with property owners and Utah Open Lands, The Nature Conservancy, or other conservation organization toward obtaining conservation easements.

Resource Management Principle 4.2 – Agriculture: Protect farmers and ranchers' access to water resources and promote water-wise best management practices.

**Resource Management Action Item 4.2.1 – Agriculture:** Ensure continued access to, and protection of, points of diversion, irrigation canals, headgates, storage and other irrigation infrastructure on both private and public lands.

**Resource Management Action Item 4.2.2 – Agriculture:** Promote water-wise best management practices for agricultural water conservation, where appropriate.

**Resource Management Principle 4.3 – Agriculture:** Support current coyote control programs, and work with the Division of Wildlife Resources to expand predator control efforts to include skunks, raccoons and other similar predators in agricultural areas.

**Resource Management Principle 4.3 – Agriculture:** Support agri-tourism as a means for agricultural operators to diversify their operations and effectively utilize smaller parcels of agricultural land.

## Mining, Mineral Resources, Energy Resources, and Nuclear Waste Disposal

**Resource Management Goal 5 – Mining:** Support the continuation of mining operations in the County in a manner that minimizes adverse impacts and preserves character of the planning area. This goal is also a goal of Chapter 3: Land Use by reference.

**Resource Management Principle 5.1 – Mining:** Provide opportunities for mineral mining and gravel and rock extraction in appropriate areas and with appropriate operational conditions.

**Resource Management Action Item 5.1.1 – Mining:** Work cooperatively with the Utah Division of Forestry, Fire and State Lands to ensure continuation of mining and minerals extraction on the bed of the Great Salt Lake is both protected and conducted in a manner that protects the wildlife, recreational, cultural and other resources of Great Salt Lake and surrounding community.

**Resource Management Action Item 5.1.2 – Mining:** Amend existing zoning regulations to restrict mining operations to a specific mining zone.

**Resource Management Action Item 5.1.3 – Mining:** Require mining operations to petition the County for a zone change prior to initiation of the operation.

**Resource Management Action Item 5.1.4 – Mining:** Require all mining operations to prepare reclamation plans, and ensure that financial surety to complete required reclamation is held by a responsible agency. Consider requiring a development agreement for large scale mining activities prior to formal rezoning.

Resource Management Goal 6 - Renewable Energy: Support the development of renewable energy resources.

**Resource Management Principle 6.1** – **Renewable Energy:** Provide opportunities for the creation of renewable energy resources, such as solar, wind power, and geothermal energy. Provide appropriate aesthetic mitigation or screening to protect the property values of neighboring owners.

**Resource Management Action Item 6.1.1 – Renewable Energy:** Amend zoning ordinances to identify properties whereon appropriate solar overlay zones can be applied. Amend the solar overlay zone for consistency and predictability as it's applied to all property.

## Wildfire Management

Resource Management Goal 7 - Wildfire Management: Provide effective wildfire management.

Refer to Principles 6.2 and 6.3 of Chapter 7: Utilities and Services

## **Noxious Weeds**

Resource Management Goal 8 - Noxious Weeds: Manage the spread of noxious and invasive vegetation.

Resource Management Principle 8.1 – Noxious Weeds: Provide effective prevention of the introduction and the spread of noxious weeds.

**Resource Management Action Item 8.1.1 – Noxious Weeds:** The County, through its Weeds Board, will continue to work cooperatively with the U.S. Forest Service, the Utah Association of Conservation Districts (UACD) and the federal NRCS to implement the initiatives outlined in the NRCS Weber County Resource Assessment (2013).

# Water Resources

# Water Rights

**Resource Management Goal 9 – Water Rights and Access:** Protect water rights and the ability to access authorized points of diversion and water conveyance works.

**Resource Management Principle 9.1 – Water Rights and Access:** The transfer and use of water rights in Weber County must be carefully monitored to ensure compliance with state law.

**Resource Management Action Item 9.1.1 – Water Rights and Access:** Weber County will continue to cooperate with and support the Weber Basin Water Conservancy District as it monitors water rights applications filed in the planning area to ensure water rights are managed in accordance with State law and the rules of the Utah State Engineer.

**Resource Management Principle 9.2 – Water Rights and Access:** Continue to support water rights' points of diversion and authorized water storage, conveyance, and measuring infrastructure accessibility to approved water users.

**Resource Management Action Item 9.2.1 – Water Rights and Access:** Weber County will conduct planning and development review, and will strive to monitor the planning and development review of other nearby jurisdictions, to ensure continued access to and maintenance of authorized water infrastructure.

## Water Quality and Hydrology

Resource Management Goal 10 - Water Quality and Hydrology: Keep surface water and groundwater clean.

**Resource Management Principle 10.1 – Water Quality and Hydrology:** Protect surface and groundwater quality.

Resource Management Action Item 10.1.1 – Water Quality and Hydrology: In tandem with Land Use Action Item XXX, protect water ways and floodplain areas from development-related uses.

**Resource Management Action Item 10.1.1 – Water Quality and Hydrology:** Continue to support stormwater pollution prevention measures and ensure each development project provides adequate pollution prevention plans.

**Resource Management Goal 11 – Water Quality and Hydrology:** Strive for water-wise best practices to protect water supplies as the community grows.

Resource Management Principle 11.1 – Water Quality and Hydrology: Weber County will strive to provide policies that ensure adequate water supply exists for culinary, industrial, fisheries, irrigation and other uses.

**Resource Management Action Item 11.1.1 – Water Quality and Hydrology:** Work with the Weber Basin Water Conservancy District, and other water service providers in the planning area, to ensure adequate supplies of primary and secondary water meet the County's needs.

**Resource Management Action Item 11.1.2 – Water Quality and Hydrology:** Pursue low impact development regulations that encourage groundwater recharge near the location where precipitation falls.

**Resource Management Action Item 11.1.3 – Water Quality and Hydrology:** Continue to monitor drought conditions and search for opportunities to implement water-wise and water conservation best practices.

**Resource Management Action Item 11.1.4 – Water Quality and Hydrology:** Support the creation of a fresh water impoundment in Bear River Bay to expand available water reserves for the area.

**Resource Management Action Item 11.1.5 – Water Quality and Hydrology:** Pursue other opportunities to tap available water resources that are outside the local Ogden/Weber River basins.

Resource Management Goal 12 – Water Quality and Hydrology: Protect the Great Salt Lake and its resources.

**Resource Management Principle 11.1 – Water Quality and Hydrology:** Work cooperatively with the State of Utah to find opportunities to protect and restore the shrinking Great Salt Lake.

#### **Flood Plains and River Terraces**

Resource Management Goal 12 - Flood Plains and Rivers: Protect river corridors and riparian areas.

**Resource Management Principle 12.1 – Flood Plains and Rivers:** The Weber River floodplain, wetland areas associated with the meander corridor, and streamside vegetation, should be protected from development.

**Resource Management Action Item 12.1.1 – Flood Plains and Rivers:** Implement a setback from the high-water line on either side of the river for protection of hydrologic and riparian function. Require site analysis for all development within 200 feet of the high-water line of the Weber River to determine whether additional protections of hydrologic and riparian function should be provided.

**Resource Management Action Item 12.1.2 – Flood Plains and Rivers:** In tandem with Land Use **Principle XXX,** and **Recreation Principle XXX,** as development occurs along waterways, require public trails for bicycles, pedestrians, and horses within the setback, and if properties are purchased or donated, parks and open spaces can be developed for recreational and educational purposes.

## **Recreation Resources**

**Resource Management Goal 13 – Recreation:** Support and promote the recreational and lifestyle opportunities of living in proximity to public lands.

**Resource Management Principle 13.1 – Recreation:** Support simplifying and streamlining the Forest Service permitting processes for guiding, recreational competitions, and similar activities in the National Forest.

**Resource Management Action Item 13.1.1 – Recreation:** Monitor National Forest planning and rule-making as it pertains to recreational access to and encourage a simplified or expedited authorization system.

**Resource Management Principle 13.2 – Recreation:** Support the development and operation of recreational facilities on both private and public lands.

**Resource Management Action Item 13.2.1 – Recreation:** Work with private owners in Malan's Basin and other areas within and adjacent to National Forest Lands to provide recreational opportunities and maintain access to National Forest System lands.

Resource Management Goal 14 – Recreation: Support and promote the goals, policies, and action items of the Parks and Recreation Chapter of this plan.

## Wildlife and Sensitive Lands Resources

## Resource Management Goal 15 - Wildlife: Support the healthy management of wildlife and wildlife resources.

Resource Management Principle 15.1 – Wildlife: Cooperate and coordinate with wildlife resource agencies.

**Resource Management Action Item 15.1.1 – Wildlife:** Continue to work cooperatively with the Utah Division of Wildlife Resources to protect and provide appropriate access to the wildlife resources of Great Salt Lake and its environs.

**Resource Management Action Item 15.1.2 – Wildlife:** Provide support for additional efforts to enhance habitats and overall productivity of wildlife in West Central Weber. In tandem with Land Use Action Item X, support or help facilitate a wetlands bank area on or adjacent to existing waterfowl nesting area(s).

**Resource Management Action Item 15.1.3 – Wildlife:** Continue to work cooperatively with the U.S. Forest Service and the Utah Division of Wildlife Resources to protect and provide appropriate access to and management of the wildlife resources of the National Forest.

**Resource Management Action Item 15.1.4** – **Wildlife:** Develop or support regulations that minimize human impact on mapped critical wildlife migration areas.

**Resource Management Principle 15.2 – Wildlife:** Protect the waterfowl resources and habitat of the Great Salt Lake.

**Resource Management Action Item 15.2.1 – Wildlife:** Maintain the existing shoreline zone along the lake bed. Seek opportunities as wetlands are created or identified adjacent to the shoreline to rezone those areas to shoreline or open space zones.

**Resource Management Action Item 15.2.2 – Wildlife:** Continue to support the State in its management responsibilities of migratory bird and bird habitat protection as found in XXX<sup>25</sup>.

Resource Management Goal 16 - Sensitive Lands: Protect sensitive lands

**Resource Management Principle 16.1 – Sensitive Lands:** Provide and support protection of sensitive lands for the betterment of a clean and healthy environment.

**Resource Management Action Item 16.1.1 – Sensitive Lands:** Encourage and support the Corps of Engineers and other local governmental agencies to conduct a wetland delineation study, which could be combined with a Sensitive Area Management Plan (SAMP) and a shoreline protection plan. The SAMP engages government agencies, property owners, and local planning staff in the development of a management plan that treats property owners equitably, resolves critical issues, and at the same time protects valuable natural resources. Create mutual gain options that resolve property owner concerns with resource agency concerns.

**Resource Management Action Item 16.1.2 – Sensitive Lands:** As sensitive lands are identified and determined to be inappropriate for development, the land should be zoned as Open Space O-1.

#### Socio-Economic Resources

Cultural, Historical, Geological and Paleontological Resources

Resource Management Goal 17 – Culture and History: Protect and celebrate the cultural and historical roots of the planning area.

**Resource Management Principle 17.1 – Culture and History:** Promote the history of the area and pay tribute to the people who came before us by protecting historic sites and artifacts, and by publicly promoting the stories of the past.

**Commented [GU6]:** Cite DWR waterfowl management plan.

<sup>&</sup>lt;sup>25</sup> Cite source

**Resource Management Action Item 17.1.1 – Culture and History:** Weber County will continue to support inventory efforts by the U.S. Forest Service and State agencies to document American Indian sites as well as the early European settlement of the area.

**Resource Management Action Item 17.1.2 – Culture and History:** Weber County will support the mission of the Weber County Historical Society.

Resource Management Action Item 17.1.3 – Culture and History: In tandem with Community Character Principle X, during small area planning explore opportunities to incorporate historical sites, stories, and legacies into the social fabric of the area.

### **Law Enforcement**

Resource Management Goal 18 – Law Enforcement: Protect people, property, and resources.

**Resource Management Principle 18.1 – Law Enforcement:** Cooperate and coordinate County law enforcement resources with State and Federal law enforcement resources.

**Resource Management Action Item 18.1.1 – Law Enforcement:** Weber County will continue to support effective coordination and cooperation among the federal, state, and local law enforcement agencies in the planning area.

## **Economic Considerations**

**Resource Management Goal 19 – Economics:** Continue to support agriculture, mining, tourism and recreation as important components of the County's economy, as otherwise provided in this general plan.

#### **Air Quality**

#### Resource Management Goal 20 - Air Quality: Protect the quality of the air.

**Resource Management Principle 20.1 – Air Quality:** Reduce pollution and emissions by incrementally adjusting how the population uses land.

**Resource Management Action Item 20.1.1 – Air Quality:** Weber County will continue to support the Utah Department of Air Quality implementation plans for meeting and continuing to meet the NAAQS in the planning area. These plans provide relevant background, pollutant sources, and the selected control measures for each non-attainment case.

**Resource Management Action Item 20.1.2 – Air Quality:** In tandem with related transportation, active transportation, and land use goals, principles, and action items, support the reduction of the population's emissions by providing multiple efficient modes of transportation, including transit and bicycle and pedestrian facilities, and provide homes in closer proximity of work and play destinations.

**Resource Management Action Item 20.1.3 – Air Quality:** Consider requiring higher emissions efficiency rating of homes and other buildings in the planning area.

**Resource Management Action Item 20.1.4 – Air Quality:** Ensure manufacturing uses have appropriate emissions scrubbing to create minimal, if any, impact on air quality.

Resource Management Action Item 20.1.5 – Air Quality: In tandem with Resource Management Action Item X, pursue avenues to reverse the shrinking of the Great Sale Lake to ensure the heavy metals and contaminants of the lakebed do not become airborne.

## Nuclear Waste

Resource Management Goal 20 – Nuclear Waste: Reject the storage of nuclear waste anywhere within Weber County.  $^{\rm 26}$ 

**Resource Management Principle 20.1 – Nuclear Waste:** Nuclear and radioactive waste should not be stored anywhere in Weber County, nor anywhere within vicinity of the borders of Weber County.

**Resource Management Action Item 20.1.1 – Nuclear Waste:** Revise ordinances to specifically prohibit the storage of nuclear or radioactive waste in the county.

<sup>&</sup>lt;sup>26</sup> UCA 17-27a-401(4) requires the county to plan for or specifically reject the storage of nuclear and radioactive waste.

# **Chapter 9: Weber County Islands**

## Vision

Unincorporated islands throughout Weber County should be annexed into an adjacent city for the more equitable provision of municipal services.

## **Existing and Projected Conditions**

Properties in unincorporated islands substantially require the same municipal services and resources as properties in adjacent municipalities, but do not generally pay a proportionate property tax for the level of services received. Historically, the unincorporated areas of Weber County have received lesser municipal services because access to them was more challenging. However, as city boundaries expand and surround lands not otherwise incorporated, access to and provision of municipal services has become less challenging and, in cases such as emergency services and policing, required regardless of jurisdiction or service-compensation through municipal property tax. This creates inequity in the provision of services, and creates a disproportionate impact on both municipal and county budgets.

Usually, annexation of unincorporated area requires no filed protest from the majority of affected landowners. In addition to this, State code also allows a municipality to annex an unincorporated island without considering filed protests if the County Commission has recommended they do so. In 2017, the Weber County Commission passed the below listed resolutions that recommend an adjacent city annex all or part of an unincorporated island.

- Resolution No. 23-2017 Riverdale City
- Resolution No. 24-2017 Harrisville City
- Resolution No. 25-2017 Uintah City
- Resolution No. 26-2017 North Ogden City
- Resolution No. 41-2017 Roy City
- Resolution No. 48-2017 Ogden City

Of these, only Roy and Ogden City have taken action to absorbed unincorporated islands.

## [Insert Map of islands here]

## **Goals, Principles & Implementation Actions**

#### Unincorporated Islands Goal 1: Eliminate all unincorporated islands and prevent the creation of new ones.

Unincorporated Islands Principle 1.1: All unincorporated islands should be annexed into an adjacent city.

Unincorporated Islands Action Item 1.1.1: Encourage developers to work with adjacent cities to annex property prior to development.

**Unincorporated Islands Action Item 1.1.2:** In the event Unincorporated Islands Action Item 1.1.1 is not successful, incentivize development opportunities in unincorporated islands as long as the developer enters into a development agreement, applicable to all resulting property owners of the development, to withhold their right to protest a future annexation into an adjacent city.

Unincorporated Islands Action Item 1.1.3: Review and respect each city's annexation area and plan, including general plan that will be applied to an island after annexation, and attempt to comply with it to the extent possible whilst still applying Unincorporated Islands Action Item 1.1.2.

**Unincorporated Islands Action Item 1.1.4:** Find ways to provide efficient street and infrastructure connections with other streets and infrastructure in the adjacent city.

**Unincorporated Islands Action Item 1.1.5:** Unless a compelling county interest exists otherwise, do not allow the creation of any more unincorporated islands, and use caution prior to allowing the creation of an unincorporated peninsula. A peninsula should only be created if it advances the objective for municipal service to be provided by a municipality.

**Unincorporated Islands Action Item 1.1.6:** Work with state legislators to amend the unincorporated island and peninsula code to include an island that is bounded on one side by a different unincorporated county, or by an area served by a different planning area general plan within the same county.

# Appendices

1. Planning History/Process/Timeline

## 2. Public Engagement Details

- A. Original Planning Process (county staff)
- B. Engagement results from current process (Landmark)
- C. Final Workshop Results (Landmark pending)

## 3. Plan Elements – Detailed Data and Findings

- A. Community Character
- B. Land Use
- C. Housing
- D. Transportation
- E. Utilities & Public Services
- G. Parks & Recreation
- H. Environment and Resource Management
- I. Weber County "Islands"

## 4. Glossary of terms

5. Data and Information from Others

**Commented [E7]:** Perhaps similar to Ogden Valley Plan, hyper-linked to main document.

# 1. Planning History/Process/Timeline

# 2. Public Engagement Details

# A. Original Planning Process

# B. Engagement results from current process

Town Hall

West Central Scenarios Open House

Uintah Highlands Open House

West Central Followup Open House

Planning Commission Work Sessions, with public involvement

## C. Final Workshop Results

- 3. Plan Elements Detailed Data and Findings
  - A. Community Character
  - B. Land Use

#### С. Demographics and Housing

The Demographics and Housing chapter of the Western Weber General Plan was created in partnership with the Wasatch Front Regional Council, utilizing technical assistance offered through their Transportation and Land Use Connection grant. Assisting in creating an updated moderate income housing plan was only part of the grant. They also provided a county-wide housing study.<sup>27</sup> The following information is derived from that housing study, and sets up general methods that help create the Demographics and Housing chapter.

## Main Findings:

Weber County is Seeing Booming Population Growth and Changing Population Characteristics

- Weber County's population grew 13% between 2010 and 2020 and is expected to grow by 70% in the next 40 years<sup>28</sup>, resulting in a substantial increase in housing demand.
- Weber County's average household size is increasing despite its median age increasing and the percent of households with children under 18 decreasing. This suggests that the increasing household size is due to more intergenerational households and cohabitation than increased children in the home. This is a sign that living alone may be becoming prohibitively expensive for Weber County residents.
- Weber County is becoming more diverse, with a significant increase in minority households over the past decade. Communities with the most diversity also tend to have lower median household incomes.

High but Potentially Declining Cost-Burden in Weber County

Weber's renter households are significantly more cost-burdened by housing than Davis County, and only slightly less cost-burdened than Salt Lake County and the State of Utah, despite having substantially lower rents (due to its lower median household income). While Weber County became less cost-burdened from 2010 to 2019, rising housing and rental prices between 2019 and 2022 indicate that the share of costburdened households in Weber County can be expected to rise, and homeownership rates decline.

More Affordable Housing Units Are Needed Throughout Weber County

- As of 2019, the county was short over 1,300 units for low and very low-income households. This deficit is likely much larger in 2022.
- Fifty-five percent of Weber County's rental units are affordable for households below 80% Area Median Household Income. While Weber County has a surplus of moderate-income units (50%-80% Area Median Household Income), it lacks 1,322 low-income and very low-income units for those below 50% Area Median Household Income (likely more with rising housing costs from 2019-2021). Ogden provides over 68% of the County's moderate-income housing (MIH). Ogden, Riverdale, and Washington Terrace are the only municipalities that offer more than their share of MIH relative to their population. Many of the County's greatest contributors to MIH are also nearing build-out, meaning they have limited land available to construct new housing. Unless other, still developing communities start providing more affordable housing, the County deficit in affordable units will likely grow as the County's population increases.

Moderate-Income Housing (MIH) is Not Equally Distributed Across Weber County

- Ogden provides 68% of MIH. Only three municipalities in Weber County provide a share of affordable housing that is proportionate to their population. Additionally several of the municipalities providing the most MIH are approaching build-out absent increases in in-fill development or zoning changes. Communities with Greatest Projected Growth are also the Least Affordable
  - West Haven, North Ogden, and Hopper are projected to account for most population growth in the County through 2060. However, all are among the highest median rents in the County. In fact, North Ogden has the second-highest rent, and Hooper has the 4th. All three communities have high percentages

<sup>&</sup>lt;sup>27</sup> [need citation and link to study website]

<sup>&</sup>lt;sup>28</sup> Cite WFRC and/or Kem C. Gardner Institute.

of cost-burdened households and contribute substantially less to the County MIH supply relative to their population.

Most Developable Land is in the western parts of Weber County and Higher-Cost Areas

- Most of the County's remaining developable land is located in areas with high median housing costs. The
  majority of growth is anticipated to occur in these areas. Much of the remaining developable land lies in
  unincorporated western Weber County and the more rural and suburban municipalities in that area. At
  almost 44,000 potentially developable acres, Weber County has room for continuing its trend of strong
  population growth. However, current zoning in many of these areas limits residential density, potentially
  hindering housing affordability and leading to long commutes as outlying areas develop.
- West Central Weber is Racially Homogeneous with Above-Average Income
  - Western Weber has a largely racially homogeneous population (97% white) that has above-average household income (\$79,192).

West Central Weber does not provide its Fair-Share of Affordable Housing

• The Western Weber Planning Area is not pulling its weight in affordable housing regionally. In 2019, the Western Weber Planning Area supplied 3.3% of the affordable housing in Weber County and contained 8.3% of the County's population. For Western Weber to provide its fair share of affordable units relative to its population, it would need nearly three times more than its current supply.

West Central Weber has a Strong Potential for Growth but Likely Unaffordable

The community provides a small amount of moderate-income housing but has the potential for strong
population growth due to its large area of developable land. However, absent of zoning changes, it may
see further development of large-lot detached single-family homes that are likely unaffordable.

2022 Data are Best Estimates

- At the time of this analysis, the most recent available data for most variables came from the US Census Bureau's 2019 American Community Survey. Yet, affordability and the housing market changed drastically between 2019 and 2022, so having a picture of 2022 conditions is important. Various projections were calculated based on 2019 American Community Survey data as well as using Wasatch Front Regional Council's Real Estate Market Model.
- Some 2022 data were available from national resources. For example, home sale prices in Weber County
  have increased by over 73% between January 2019 and February 2022 (Redfin Data Center). The
  existence of some 2022 data allowed us to calculate rates of change and approximate figures for variables
  without 2022 data, painting a picture of 2022 conditions.

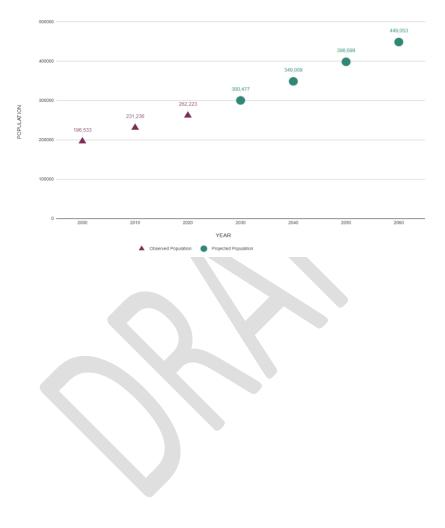
## Regional & County-wide Trends

Affordable housing is critical to a strong economy and healthy society. Yet across the Wasatch Front, affordable housing is dwindling and homelessness is rising at alarming rates. While Weber County has been known for lower housing prices than the other counties along the Wasatch Front, its lower household incomes and rising housing costs have resulted in a housing crisis throughout the county as well.

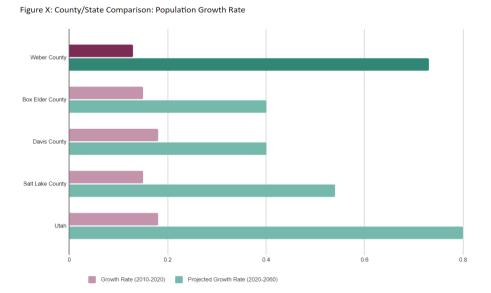
#### Population – County-Wide

As of the 2020 Census, Weber County's population was 262,223. Over the past two decades, the County's rate of growth has remained fairly consistent with 18% growth from 2000 to 2010 and 13% growth from 2010 to 2020. According to the Utah Governor's Office, the County's population is expected to continue growing at a similar rate, reaching a population of 449,052 by 2060. Figure 2.1 illustrates the County's past and project population growth.

Figure X: Past and Projected Popualtion, Weber County



As illustrated in Figure 2.2, Weber County's growth rate from 2010 to 2020 was 13% – slower than its neighboring counties and the State of Utah. However, the Governor's Office anticipates the county to grow significantly faster than its neighboring counties in the coming decades, with its population increasing by over 70% from 2020 to 2060.



Source: U.S. Census Bureau: DEC 2010, 2020 , Table P1; 2012 Baseline Projections - Utah Governor's Office of Management & Budget

Not all areas of the County are growing at similar rates, however. Growth in older, more built-out areas of the County is slowing to a crawl, while newer, more rural areas of the County are growing exponentially. Table X and Map X show the growth rates from 2010 to 2020 and anticipated growth rates from 2020 to 2060 of Weber County's various communities. West Haven was the fastest-growing community in the County, with a growth rate of 63% in the past decade. Other communities that have seen significantly higher growth rates in the past decade include Plain City (43%), Pleasant View (39%), West Central Weber (39%), and Farr West (30%).

#### Table X: Community Growth Comparison

Table X. community of	Growth Rate (2010-2020)	Projected Growth Rate (2020-2060)	% Built-Out	% of County Population	% of County Growth (2020-2060
Weber County	13%	73%	90.0%	100.0%	100.0%
West Haven	63%	249%	64.0%	6.4%	22.3%
Plain City	43%	112%	29.0%	3.0%	4.7%
Pleasant View	39%	102%	57.0%	4.2%	6.0%
West-Central Area	39%	63%	70.0%	1.5%	-
Farr West	30%	51%	59.0%	2.9%	2.1%
Marriott-Slaterville	26%	230%	38.0%	0.8%	2.6%
Hooper	26%	303%	93.0%	3.5%	14.7%
Harrisville	26%	39%	76.0%	2.7%	1.5%
Wolf Creek	23%	-	-	0.6%	-
North Ogden	21%	144%	71.0%	8.0%	16.2%
Liberty	21%	-	-	0.6%	-
Eden	15%	-	-	0.3%	-
Riverdale	11%	1%	85.0%	3.6%	0.0%
Uintah	10%	66%	73.0%	0.6%	0.6%
Roy	7%	14%	94.0%	15.0%	2.8%
South Ogden	6%	11%	88.0%	6.7%	1.1%
Ogden	5%	23%	94.0%	33.3%	10.5%
Washington Terrace	2%	44%	76.0%	3.5%	2.2%
Huntsville	-6%	-	-	0.2%	-
Uintah Highlands	-	37%	-	0.7%	-

\* Population projections unavailable for Eden, Liberty, Huntsville, and Wolf Creek

Source: U.S. Census Bureau: DEC 2010, 2020, Table P1; 2012 Baseline Projections - Utah Governor's Office of Management & Budget; Built-Out Data: Wasatch Front Regional Council (2018), AGRC 2021. Numbers in pink come from WFRC's Real Estate Market Model.

On the other hand, more built-out Weber communities are seeing significantly slower growth, including Huntsville (-6%), Washington Terrace (2%), Ogden (5%), South Ogden (6%), and Roy (7%). All these areas are expected to continue to grow at similarly low rates through 2060. However, these areas should not be overlooked as they currently account for nearly 60% of the County's population.



#### Map X: Community Comparison: Population Change 2010 to 2020

Many of the communities currently experiencing the most significant growth are expected to continue to grow at fast rates through the coming decades. West Haven, the County's fastest-growing community from 2010 to 2020, is expected to nearly quadruple its population from 2020 to 2060. Hooper is projected to grow even faster, with a growth rate of over 300%. Four other communities are expected to at least double their population by 2060, including Plain City, Pleasant View, Marriott-Slaterville, and North Ogden. It should be noted that many of the fastest-growing communities account for very small portions of the County's total population. However, with rapid growth, communities such as West Haven, Hooper, and North Ogden will soon become major population centers of the County. As a whole, Weber County communities can expect to see significant growth as soon as the next 3 and 10 years (Table X).

Last updated	7/12/2022 -	Western	Weber	Planning	Area	General	Plan	Planning
Commission D	raft (Version 1	.)						

# Table X: Community Population Comparison

	2019 Population	Estimated 2022 Population	Estimated 2025 Population	Estimated 2032 Population
Weber County	260,213	274,460	288,706	307,702
West Haven	10,286	12,207	14,128	16,689
Plain City	7,669	8,311	8,953	9,809
Pleasant View	10,839	11,664	12,489	13,589
West-Central Area	3,944	4,188	4,599	5,395
Farr West	7,385	7,666	7,947	8,321
Marriott-Slaterville	1,443	1,692	1,942	2,274
Hooper	9,152	11,229	13,306	16,075
Harrisville	6,872	7,073	7,274	7,542
Wolf Creek	1,391	1,467	1,543	1,645
North Ogden	20,582	22,809	25,037	28,007
Liberty	929	980	1,031	1,099
Eden	794	837	881	939
Riverdale	8,838	8,843	8,847	8,853
Uintah	1,439	1,510	1,582	1,677
Roy	39,613	40,014	40,415	40,950
South Ogden	17,199	17,340	17,480	17,668
Ogden	87,773	89,261	90,749	92,732
Washington Terrace	9,022	9,320	9,619	10,017
Huntsville	628	662	697	743
Uintah Highlands	1,832	1,896	1,944	2,074

\*For communities highlighted in gray, the County's projected growth rate was used to estimate their 2022 population.

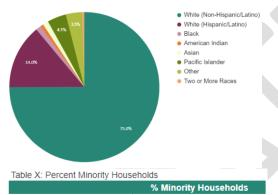
\*For communities highlighted in pink, the projected growth rate was calculated using the WFRC's Real Estate Market Model. All other communities used U.S. Census Bureau ACS Data.

## Demographics – County-Wide

## Race & Ethnicity

As illustrated in Chart X, three-quarters of Weber County is white and non-Hispanic or Latino, 14% is white and Hispanic or Latino, 4% Pacific Islander, and less than 4% of the population is black, Asian, American Indian, or two or more races (2019 ACS 5-Year Estimates). As shown in Table X, Weber County has 18.9% minority-headed households - more than Box Elder County, Davis County, and the State of Utah but less than Salt Lake County. The share of minority households increased from 12.5% in 2010 to 18.9% in 2019, indicating that the County may be becoming more diverse over time.

#### Median Age, Household Size, and Age Dependency Ratio



Weber County	18.9%
Box Elder County	10.5%
Davis County	13.3%
Salt Lake County	23.7%
State of Utah	17.0%
Source: U.S. Census Bureau: 2	2019 ACS 5-Year Estimates,

Source: U.S. Census Bureau: 2019 ACS 5-Year Estimates Tables CP05 & S2502.

Weber County has a median age of 32.7, similar to Box Elder and Salt Lake County and slightly older than Davis County and the State of Utah. The County's median age has increased significantly from 30.6 in 2010, signaling that the County is aging over time. Weber's youngest communities include Harrisville (28.2 years), West Haven (29.2), and Plan City (30.5) (2019 ACS 5-Year Estimates).

Weber County has a household size of 2.97 – lower than Davis, Box Elder, Salt Lake and the State of Utah. Though the average household size has increased from 2.84 in 2010 to 2.97 in 2019 – despite the county median age increasing and the percent of households with children under 18 decreasing (2019 ACS 5-Year Estimates). This suggests that the increasing household size may be due to more intergenerational households, young adults living with parents, or cohabitation amongst adults than to more children in the community.

The age dependency ratio compares the amount of traditionally dependent age groups (0-14 and 65+) to age groups that are traditionally in the workforce (15-65). Weber County has an age dependency ratio of 66.4, meaning that

66.4% of its population is likely not in the workforce (2019 ACS 5-Year Estimates). As shown in Table X, Weber's ratio lies in the middle of its neighboring counties and is similar to the state average (2019 ACS 5-Year Estimates).

2019	Median Age	Average Household Size	Age Dependancy Ratio	% Single-Parent Households	% 65+ Living Alone Households	% Households with Children Under 18
Weber County	32.7	2.97	66.4	6.9%	8.4%	40%
Box Elder County	32.6	3.1	80.3	-	-	-
Davis County	31.1	3.3	73.1	5.5%	4.5%	42%
Salt Lake County	32.6	3.0	61.4	5.2%	5.3%	35%
State of Utah	30.8	3.1	68.4	5.4%	7.3%	41%

\*Some data unavailble for Box Elder Co

Source: US Census Bureau: 2019 ACS 5-Year Estimates, Tables S0101, S1101, DP02

## Housing Characteristics – County-Wide

#### Tenure

In 2019, there were 91,756 housing units in Weber County. 66.9% of those were owner-occupied, 24.2% renteroccupied, and 8.9% vacant (*2019 ACS 5-Year Estimates*). Tenure in 2010 had a similar distribution, signally that housing tenure is remaining roughly consistent over time. Comparing Weber County's household tenure to other areas, Weber County has a greater percentage of renter-occupied housing units (26.6%) than Davis (23.0%) and Box Elder (22.2%) Counties but much lower than Salt Lake County (32.9%) and the State (29.8%) (*2019 ACS 5-Year Estimates*).

#### Housing Types – County-Wide

Table X compares housing types to neighboring counties and the State. Weber County has a similar distribution as the State overall, with 71.6% single-family, 5.3% single-family attached, 19.8% multi-family, and 3.5% mobile homes. Weber County has more multi-family than Box Elder (12.9%) and Davis (16.9%) County but less than Salt Lake County (21.9%) (*WFRC & County Assessor's Parcel Data*). Weber has a higher percentage of mobile homes than all three other counties.

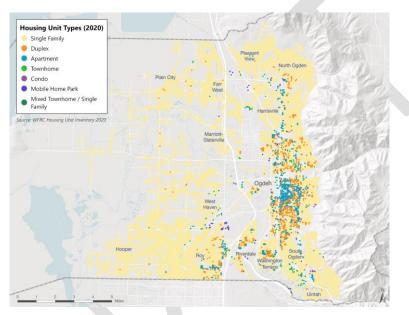
Figure X shows the geographic breakdown of built housing units throughout Weber County as of January 2020. West of I-15 predominantly consists of detached single-family housing units. Even when including areas east of I-15, Weber County's housing stock is primarily single-family by several different measures. 72% of the units in Weber County are single-family, detached units (*WFRC Housing Inventory Explorer, 2020*). Single-family units take up about 96 million square feet compared to multi-family units at 18 million square feet (*WFRC Housing Inventory Explorer, 2020*). Single-family parcels take up 62 thousand acres while multi-family parcels take up only 2.7 thousand acres (*WFRC Housing Inventory Explorer, 2020*).

### Table X: County/State Comparison: Housing Units by Type (2019)

	Single-Family Detached	Single-Family Attached	Multi-Family	Mobile Homes
Weber County	71.6%	5.3%	19.6%	3.5%
Box Elder County	81.2%	2.8%	12.9%	3.1%
Davis County	75.3%	5.1%	16.9%	2.7%
Salt Lake County	62.6%	7.2%	28.3%	1.9%
State of Utah	68.3%	6.4%	21.9%	3.4%

Source: US Census Bureau: 2019 ACS 5-Year Estimates, Table DP04

Figure X - Distribution of Housing Unit Types throughout Weber County



Source: WFRC Database, "Housing Inventory Explorer," January 2020

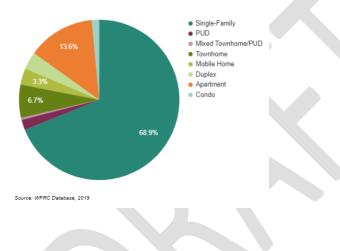
Multi-family housing is not evenly distributed across the County. Much of the western half of Weber County is overwhelmingly single-family housing units. When compared to the total housing stock of an individual community, some communities have a much higher share of multifamily housing while others have none. Wolf Creek (39.2%), Ogden (36.8%), and South Ogden (36.8%) have the highest composition of multi-family housing; the multifamily housing in Wolf Creek, however, is predominantly second homes (*WFRC & County Assessor's Parcel Data*). Multifamily housing makes up less than one percent of these communities' housing stock: Liberty, Eden, Hooper, Farr West, and Plain City (*WFRC & County Assessor's Parcel Data*).

Figure X breaks down Weber County's housing stock further, indicating its supply is predominantly single-family homes (68.9%), followed by 13.6% apartments, 6.7% townhomes, 3.5% duplexes, 3.3% mobile homes, and less than

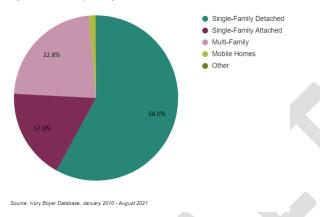
3% of planned unit developments (PUDs), condominiums, and mixed townhome/PUDs (WFRC & County Assessor's Parcel Data).

Weber's housing stock has been subtly shifting over the past decade. Figure X illustrates the share of housing permits approved by housing type from January 2010-August 2021. When comparing Figure X to Figure X, new housing is proportionally less single-family detached and mobile homes and more single-family attached and multi-family. Only 58% of housing permits in the past decade were for single-family detached units and 1.3% mobile homes, while 17.8% of permits were single-family attached and 22.8% were multi-family.

Figure X: Weber County Housing Types (2019)



#### Figure X: Weber County Housing Permits, 2010 - 2019



#### **Household Income and Cost Burden**

Table X shows Weber's 2019 median household income compared to its neighboring counties and the State of Utah. Weber County had a lower median household income (\$67,244) than Davis County (\$83,310), Salt Lake County (\$74,865), and the State of Utah (\$71,621), and a higher income than Box Elder County (\$62,233) (2019 ACS 5-Year Estimates). Accounting for inflation, median household income has increased from 2010 (\$63,412) to 2019 (\$67,224) by nearly \$4,000 (2019 ACS 5-Year Estimates).

#### Housing Costs – County-Wide

The median homeowner in Weber County spent \$1,378 per month on housing costs in 2019. That is less than the median for the State of Utah (\$1,551), Davis County (\$1,600), and Salt Lake County (\$1,645) but more than Box Elder County (\$1,298) (*2019 ACS 5-Year Estimates*). Median renters paid \$891 each month – less than the State (\$1,037), Davis County (\$1,105), and Salt Lake County (\$1,118) but more than Box Elder County (\$747) (*2019 ACS 5-Year Estimates*).

Rent and owner costs vary across Weber County's municipalities and census-designated places. Unsurprisingly, the unincorporated resort community of Wolf Creek had the highest median rent (\$2,642) and owner costs (\$2,542). Other high-rent communities included Huntsville, Hooper, and West Haven. This is particularly significant considering West Haven and Hooper are some of the County's fastest-growing communities. Over the past decade, many of the County's high-rent communities, such as Huntsville, Harrisville, Uintah, and Pleasant View permitted almost exclusively single-family homes.

### Housing and Transportation Cost-Burden

Table X also shows the percent of households (overall and renter-only) cost-burdened by housing. Despite having lower housing costs than the state overall and most of its comparable counties, a significant portion of Weber's

households is cost-burdened. A household is considered cost-burdened when it spends more than 30% of its gross income on housing. As of 2019, 23.8% of all households and 39.2% of renter households were cost-burdened in Weber County, which is lower than the State (25.8%) and Salt Lake County (27.4%) but higher than Box Elder (20.2%) and Davis County (21.4%) (*2019 ACS 5-Year Estimates*). Weber's renter households are significantly more cost-burdened than Davis County and only slightly less cost-burdened than Salt Lake County despite having substantially lower rents – likely attributed to its lower median household income (see Table X). Overall, Weber County has seen a decrease in cost burden since 2010. This might be due to increased median income and decreased median owner costs. However, rates vary significantly among communities within Weber County (Table X). In fact, 35.5% of households in Liberty were cost-burdened, while only 10.6% of households in Eden were (*2019 ACS 5-Year Estimates*).

Table X: County/State Comparison: Median Household Income, Percent Cost Burdened Housholds (2019)

2019	Median Household Income	% Cost-Burdened Households	% Cost-Burdened Renter Households	% Cost-Burdened Homeowner Households with Mortgage
Weber County	\$67,244	23.8%	39.2%	22.2%
Box Elder County	\$62,233	20.2%	32.9%	22.0%
Davis County	\$83,310	21.4%	32.2%	19.6%
Salt Lake County	\$74,865	27.4%	42.7%	24.0%
State of Utah	\$71,621	25.8%	41.9%	23.6%
Source: US Census Bu	reau: 2019 ACS 5-Year	Estimates, Table S2503	1	

2019	Median Household income	% Cost-Burdened Households	# Cost-Burdened Renter Households	% Cost-Burdened Renter Households	# Cost-Burdened Homeowner Households with Mortgage	% Cost-Burdened Homeowner Households with Mortgage
Weber County	\$67,244	23.8%	8,723	39.2%	9,660	22.2%
Liberty	\$93,583	35.5%	0	0.0%	94	19.9%
Ogden	\$50,061	28.9%	5,417	41.9%	2,869	11.8%
Wolf Creek	\$114,306	28.1%	60	69.8%	90	13.1%
Washington Terrace	\$63,503	27.9%	535	51.6%	298	10.7%
Harrisville	\$74,342	24.3%	94	41.2%	386	12.5%
Marriott-Slaterville	\$74,342	23.4%	49	40.2%	110	14.2%
West Haven	\$77,733	22.8%	419	42.3%	478	8.9%
Plain City	\$74,714	21.5%	0	0.0%	403	15.8%
Hooper	\$96,688	20.7%	36	36.0%	471	12.4%
Roy	\$70,032	20.4%	752	36.4%	1,682	10.6%
Riverdale	\$56,000	19.9%	228	25.8%	235	8.2%
South Ogden	\$68,585	19.8%	479	27.7%	689	11.6%
North Ogden	\$81,198	19.3%	334	37.8%	716	9.6%
Uintah	\$90,208	19.0%	6	10.7%	60	12.4%
Pleasant View	\$98,765	17.6%	179	41.6%	323	9.3%
Huntsville	\$69,861	17.3%	3	12.0%	36	16.1%
Farr West	\$90,917	14.7%	29	18.3%	248	9.6%
Eden	\$118,558	10.6%	0	0.0%	27	8.5%
West-central Weber	\$77,463	21%*	49	23%	No data	No data
Llintah Highlands	\$74 331	21%*	25	23%	No data	No data

Uintah Highlands \$74,331 21%\* 25 23% No data Source: US Census Bureau: 2019 ACS 5-Year Estimates, Table S2506 and B25070, and WFRC's Real Estate Market Model.

\*\*For communities highlighted in pink, the projected growth rate in median household income was calculated using the WFRC's Real Estate Market Model. All other communities used U.S. Census Bureau ACS Data. West-central Weber and Uintah Highlands data for percent cost-burdened households are estimates based on available data for similar but not exact geographies.

Transportation costs depend in part on housing location and accessibility and are an essential factor in overall affordability. A household is cost-burdened when their housing and transportation costs exceed 45% of their gross income. In 2015, housing and transportation costs consumed 46% (23% for housing, 23% for transportation) of the median household income (\$56,581), indicating that many Weber County households are cost-burdened by housing and transportation. For households at the moderate-income threshold, combined housing and transportation costs consume 53% of income on average (28% for housing and 25% for transportation). These figures are based on the

most recent version of the H+T index, which uses data from the 2015 American Community Survey, and does not consider the alarming rates of recent housing increases depicted below.

#### Monthly Housing Costs

Housing prices have skyrocketed since 2019. Median rent in Weber County rose from \$891 to \$1,084 in the past three years (2019 to 2022), which is a 22% increase (Table X) (*CoStar Group via Washington Post "Rising Rent Prices," 2022*). In that same time frame, median household sale price increased by 73% (Figures X and X) (*Redfin National Real Estate Brokerage*). In 2019, the median residential sale price was \$250,000; in 2022, the number jumped to \$433,000 (*Redfin National Real Estate Brokerage*). Assuming a 30-year fixed mortgage at 6% interest, those sale prices indicate a jump in monthly mortgage payments from \$1,499 to \$2,596. During this three year period, housing inflation rose by 9.7% too (*CPI Inflation Calculator*).

Figures X: Weber County, and Y: County Comparison of, Median Residential Sales Price over the last Four Years.



## Rental Affordability Gap Analysis

A Rental Housing Affordability Gap Analysis for Weber County is shown in Table X. Income ranges are based on Area Median Household Income. Maximum affordable rents are assumed at 30% of Area Median Household Income. The third column indicates the number of households in each income bracket, followed by the number of

rental units available for each income bracket. Column five is the difference between the number of households and the number of units available, indicating the surplus or deficit of housing units for each income range.

The lowest income brackets (30%-50% Area Median Household Income and Less than 30% Area Median Household Income) have large deficits of 336 and 986 rental units, respectively, indicating that the county is short 1,322 rental units priced at or below affordability for households at or below 50% area median income. Households in these

#### Table X: Weber County: Rental Affordability Gap Analysis (2019)

Income Range	Maximum Affordable Monthly Rent	# Households	# Rental Units Available at that Price	Surplus/Deficit of Units Available
Less than 30% AMHI (\$11886)	\$297	3,037	2,051	-986
30%-50% AMHI (\$11886-\$19810)	\$495	2,285	1,949	-336
50%-80% AMHI (\$19810-\$31696)	\$792	3,439	8,278	4,839
80%-100% AMHI (\$31696-\$39620)	\$991	2,246	4,829	2,583
100%-125% AMHI (\$39620-\$49525)	\$1,238	2,649	2,735	86
> 125% AMHI (> \$49525)	> \$ 1238	8,581	2,396	-6,185

Data source: US Census Bureau (Tables: B25118, B25119, B25056) ACS 2019 5-year data

brackets do not have enough rental housing available within their affordability range and are being forced to pay more than they can afford. There is a deficit of 6,185 rental units in the highest income bracket (>125% Area Median Household Income), meaning that 6,185 households must rent at a lower price despite being able to afford more. This results in the highest income bracket consuming most of the surplus rental units in the 50%-125% Area Median Household Income income brackets.

#### Distribution of Moderate-Income Housing Options

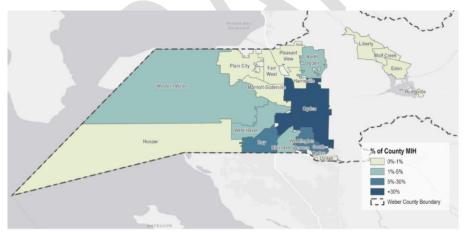
The communities in Weber County do not contribute equally to the County's Moderate-Income Housing (MIH) supply, as indicated in Map X and Table X. In fact, Ogden provides over 68.6% of the County's MIH supply while only accounting for 33% of the County's population. Ogden, Riverdale, and Washington Terrace are the only municipalities that provide more than their share of MIH relative to their population. Many of the County's greatest contributors to MIH are also nearing build-out, meaning they have limited land available to construct new housing. Unless other, still developing communities start providing more affordable housing, the County's deficit of affordable units will likely grow as the County's population increases. Communities with the biggest gaps between share of MIH and population include North Ogden (2.6% of MIH, 8.0% of population), West Haven (1.1% of MIH, 6.4% of population), Pleasant View (0.8% of MIH, 4.2% of population), and Hooper (0.2% of MIH, 3.5% of population). All of these communities are some of the County's fastest-growing communities and are expected to account for nearly 60% of the County's growth through 2060. Thus, it will be vital that these communities start providing affordable housing relative to their population.

Last updated 7/12/2022 - We	estern Weber	Planning	Area	General	Plan	Planning
Commission Draft (Version 1)						

Community	% of County MIH	% of County Population	% Developable	Developable Acres
Ogden	68.6%	33.3%	6.5%	1,150
Roy	6.5%	15.0%	6.1%	317
South Ogden	6.4%	6.7%	11.7%	294
Washington Terrace	5.2%	3.5%	24.0%	309
Riverdale	4.2%	3.6%	15.1%	446
Western Weber	3.3%	8.3%	30.2%	21,010
North Ogden	2.6%	8.0%	29.3%	1,415
West Haven	1.1%	6.4%	36.0%	2,483
Plain City	0.8%	3.0%	70.7%	5,503
Pleasant View	0.8%	4.2%	43.5%	1,952
Farr West	0.6%	2.9%	41.3%	1,559
Harrisville	0.6%	2.7%	27.3%	453
Marriott-Slaterville	0.4%	0.8%	62.0%	2,928
Hooper	0.2%	3.5%	6.6%	3,706
Uintah	0.2%	0.6%	27.2%	218
Huntsville	0.1%	0.2%	No Data	No Data
Wolf Creek	0.1%	0.6%	No Data	No Data
Eden	0.0%	0.3%	No Data	No Data
Liberty	0.0%	0.6%	No Data	No Data
West-central Weber	No data	1.5%	No Data	No Data
Uintah Highlands	No data	0.7%	No Data	No Data

## Table X: Affordable Housing & Land Availability Community Comparison (2019)

Map X: Percent of County Moderate-Income Housing Supply, by Community



Commented [E8]: Update West Central with corrected numbers

## Affordability Gap Looking Ahead

If current housing trends continue, housing will become increasingly expensive. Based on rates of change between 2019 and 2022, median monthly rent could increase to \$1,319 in 2025, which is a 148% increase in costs from 2019 (Table X). Using 2019 to 2022 trends, median residential sale price is also likely to increase sharply. The median

residential sale price may rise to \$749,956 in 2025, which is almost three times the median residential sale price of \$250,000 in 2019 (Redfin).

Table X: Recent Changes in Housing Costs

Weber County	Median Montly Rent	Housing Inflation by 2019 Dollars	Median Residential Sale Price	Monthly Mortgage Payment for 30-year fixed 6% interest rate at the Median Residential Sale Price
2019	\$891	\$1.00	\$250,000	\$1,499
2022	\$1,084	\$1.10	\$433,000	\$2,596
Rate of Increase:	21.7%	9.7%	73.2%	73.2%
2025 Projection	\$1,319	\$1.21	\$749,956	\$4,496

\*2022 Median Monthly Rent Methodology: According to a national study by the firm Costar, rent increased by 21.7% in Weber County between 2019 and 2022. That rate of 21.7% was used with the baseline 2019 ACS data to estimate the costs for 2022. <u>https://www.washingtonpost.com/business/interactive/2022/rising-rent-prices/</u>

\*Median Residential Sale Price Methodology: Data from Redfin https://www.redfin.com/news/data-center/

\*Inflation data from https://www.in2013dollars.com/us/inflation/2019/

Because of these large increases in cost over the past three years, the percentage of cost-burdened households has likely increased. Using a predicted growth rate for median household income, Weber County's median rent increase of 22%, and Weber County's anticipated annual growth rate of 4.38%, it is possible to estimate the percentage of cost-burdened renter households in 2022 and onward. These estimates paint a bleak picture of housing affordability within Weber County, as only seven communities are estimated to have less than 99% of their renter households be cost-burdened with housing by 2022 (Table X). At minimum these projections show that, if the current pattern of housing cost increases to median household income increases continues, then housing will be increasingly unaffordable to most residents.

	2022 Es	stimate	2025 Estimate		
	Median Household Income	% Cost-Burdened Renter Households	Median Household Income	% Cost-Burdened Renter Households	
Weber County	\$75,717	>99%	\$84,189	>99%	
Liberty	\$105,374	<1%	\$117,166	<1%	
Ogden	\$58,389	>99%	\$62,676	>99%	
Wolf Creek	\$128,709	>99%	\$143,111	>99%	
Washington Terrace	\$71,504	>99%	\$79,506	>99%	
Harrisville	\$83,709	>99%	\$93,076	>99%	
Marriott-Slaterville	\$83,709	>99%	\$93,076	>99%	
West Haven	\$87,527	>99%	\$97,322	>99%	
Plain City	\$84,128	<1%	\$93,542	<1%	
Hooper	\$108,871	>99%	\$121,053	>99%	
Roy	\$78,856	>99%	\$87,680	>99%	
Riverdale	\$63,056	>99%	\$70,112	>99%	
South Ogden	\$77,227	>99%	\$85,868	>99%	
North Ogden	\$91,429	>99%	\$101,660	>99%	
Uintah	\$101,574	53%	\$112,940	>99%	
Pleasant View	\$111,209	>99%	\$123,654	>99%	
Huntsville	\$78,663	59%	\$87,466	>99%	
Farr West	\$102,373	91%	\$113,828	>99%	
Eden	\$133,498	<1%	\$148,435	<1%	
West-central Weber	\$78,793	22%	\$80,005	42%	
Uintah Highlands	\$75,766	No data	\$76,615	No data	

#### Table X: 2022 and 2025 Percent Cost-Burdened Households: Community Comparison

Source: US Census Bureau: 2019 ACS 5-Year Estimates, Table S2506 and B25070, projected to 2022 and 2025, and WFRC's Real Estate Market Model.

In addition to increased housing costs, insufficient wage increases are also responsible for the predicted increase in cost-burdened households. Wages and income are not keeping pace with housing costs. Using the 4.2% annual growth rate in median household income between 2017 and 2019 as an estimate for the rate of change between 2019 and 2022, median household income has lagged far behind inflation, rent increases, residential sale price increases, and mortgage payment increases. The median household could not afford the monthly mortgage for new units at the median sales price in any community in Weber County except Wolf Creek and Eden in 2022 (Table X). This means that single-family homes available on the market will continue to be largely unaffordable to the majority of the population. Median households are predicted to be able to afford the median monthly rent; however, cost is not the only factor in housing affordability.

Commented [E9]: Need to project out 5 years.

#### Table X: Can the median household afford mortgage and rent in 2022 and 2025?

	2022			2025				
Median Monthly Rent:	\$1,084			\$1,319 \$4,498				
Monthly Mortgage for New Units at Median Sales Price:	\$2,598							
	2022 Median Household Income Estimate	Maximum Monthly Costs for Mortgage or Rent, without utilities	Able to afford mortgage?	Able to afford rent?	2025 Median Household Income Estimate	Maximum Monthly Costs for Mortgage or Rent, without utilities	Able to afford mortgage?	Able to afford rent?
Weber County	\$75,717	\$1,693	No	Yes	\$85,257	\$1,931	No	Yes
Liberty	\$105,374	\$2,434	No	Yes	\$118,652	\$2,766	No	Yes
Ogden	\$56,369	\$1,209	No	Yes	\$63,471	\$1,387	No	Yes
Wolf Creek	\$128,709	\$3,018	Yes	Yes	\$144,928	\$3,423	No	Yes
Washington Terrace	\$71,504	\$1,588	No	Yes	\$80,514	\$1,813	No	Yes
Harrisville	\$83,709	\$1,893	No	Yes	\$94,256	\$2,156	No	Yes
Marriott-Slaterville	\$83,709	\$1,893	No	Yes	\$94,256	\$2,156	No	Yes
West Haven	\$87,527	\$1,988	No	Yes	\$98,556	\$2,264	No	Yes
Plain City	\$04,120	\$1,903	No	Yes	\$94,720	\$2,160	No	Yes
Hooper	\$108,871	\$2,522	No	Yes	\$122,588	\$2,865	No	Yes
Roy	\$78,856	\$1,771	No	Yes	\$88,792	\$2,020	No	Yes
Riverdale	\$63,056	\$1,376	No	Yes	\$71,001	\$1,575	No	Yes
South Ogden	\$77,227	\$1,731	No	Yes	\$86,957	\$1,974	No	Yes
North Ogden	\$91,429	\$2,086	No	Yes	\$102,949	\$2,374	No	Yes
Uintah	\$101,574	\$2,339	No	Yes	\$114,373	\$2,659	No	Yes
Pleasant View	\$111,209	\$2,580	No	Yes	\$125,222	\$2,931	No	Yes
Huntsville	\$78,663	\$1,767	No	Yes	\$88,575	\$2,014	No	Yes
Farr West	\$102,373	\$2,359	No	Yes	\$115,271	\$2,682	No	Yes
Eden	\$133,498	\$3,137	Yes	Yes	\$150,317	\$3,558	No	Yes
West-Central Weber	\$78,793	\$1,770	No	Yes	\$80,005	\$1,800	No	Yes
Uintah Highlands	\$75,766	\$1,694	No	Yes	\$76,515	\$1,713	No	Yes

Unitah Highlands \$70,000 \$1.894 No Yes \$70,010 \$1,713 Source: US Census Bureau: 2019 ACS 5-Year Estimates projected to 2022 and 2025. For West-Central Weber and Ulintah Highlands, 2022 estimate comes from WFRC's Real Estate Market Model, rather than projections from ACS. Methology: 30% multipled by MHI gives yearly housing budget, divide by 12 months, then minus 200 for utilities

Indeed, when taking projected housing availability into account, renting as an affordable housing option is not predicted to be sufficient. The gap between the number of units and number of households will likely increase, creating a larger deficit of available housing units across income brackets (Table X). While Weber County lacked 7,508 units in 2019, the county may lack as many as 25,158 units by 2032.

Table X: Weber County Affordability Gap Over Time

Year	Deficit of Units Available across Income Brackets	
2019	-7,508	
2022	-8,805	
2025	-11,071	
2032	-25,158	
	19, B25056) ACS 2019 5-year I to 2022, 2025, and 2032.	

Commented [E10]: Need to project out 5 years.

In 2025, households at 80% to 100%, 100% to 125%, and over 125% of the area median household income will have the largest deficits in available units (Table X). In 2032, those income brackets as well as the 50% to 80% area median household income bracket will face large deficits.

Table X: Weber County: Projected Rental Affordability Gap Analysis (2022)

Income Range	Maximum Affordable Monthly Rent	# Households	# Rental Units Available at that Price	Surplus/Deficit of Units Available
Less than 30% AMHI (\$11886)	\$367	2,824	2,423	-401
30%-50% AMHI (\$11886-\$19810)	\$612	2,193	4,096	1,904
50%-80% AMHI (\$19810-\$31696)	\$980	3,901	9,855	5,953
80%-100% AMHI (\$31696-\$39620)	\$1,225	2,967	2,739	-228
100%-125% AMHI (\$39620-\$49525)	\$1,531	2,619	281	-2,338
> 125% AMHI (> \$49525)	> \$ 1531	8,017	2,179	-5,838

Data source: US Census Bureau (Tables: B25118, B25119, B25056) ACS 2019 5-year data

## Table X: Weber County: Projected Rental Affordability Gap Analysis (2025)

Income Range	Maximum Affordable Monthly Rent	# Households	# Rental Units Available at that Price	Surplus/Deficit of Units Available
Less than 30% AMHI (\$11886)	\$438	2,720	2,910	190
30%-50% AMHI (\$11886-\$19810)	\$729	2,114	6,753	4,638
50%-80% AMHI (\$19810-\$31696)	\$1,167	5,235	8,297	3,063
80%-100% AMHI (\$31696-\$39620)	\$1,459	3,092	2,055	-1,037
100%-125% AMHI (\$39620-\$49525)	\$1,824	3,414	533	-2,881
> 125% AMHI (> \$49525)	> \$ 1824	7,540	387	-7,153
Dete severe UD Oseren Durren (Tehl			OO 40 E waard data	

Data source: US Census Bureau (Tables: B25118, B25119, B25056) ACS 2019 5-year data

## Table X: Weber County: Projected Rental Affordability Gap Analysis (2032)

Income Range	Maximum Affordable Monthly Rent	# Households	# Rental Units Available at that Price	Surplus/Deficit of Units Available
Less than 30% AMHI (\$11886)	\$531	2,122	4,190	2,068
30%-50% AMHI (\$11886-\$19810)	\$886	1,755	8,848	7,093
50%-80% AMHI (\$19810-\$31696)	\$1,417	8,789	5,387	-3,402
80%-100% AMHI (\$31696-\$39620)	\$1,771	4,474	681	-3,793
100%-125% AMHI (\$39620-\$49525)	\$2,214	5,010	246	-4,765
> 125% AMHI (> \$49525)	> \$ 2214	13,360	162	-13,198

Data source: US Census Bureau (Tables: B25118, B25119, B25056) ACS 2019 5-year data

## D. Transportation

- Insert proposed cross sections
  - o Minor Residential
  - o Major Residential
  - o Minor Collector
  - Major Collector
  - o Minor Arterial
  - Major Arterial
- Insert grid pattern street map for full build-out
  - Insert street and pathway network typologies
  - Street variety of transportation connections
  - o Context sensitive street types based on land uses
- Insert street connectivity policy
- Insert street typologies
- Insert traffic calming measures/recommendations [see summit county]
- Insert bicycle infrastructure categories from WFRC

# E. Utilities & Public Services

• Insert Image of missing infrastructure west of Combe Drive (curb and gutter (and sidewalk))

- G. Parks & Recreation
- H. Environment and Resource Management
  - List data sources that created the original CRMP
- I. Weber County "Islands"

# 4. Glossary of terms

# 5. Data and Information from Others